A Local Plan for Ribble Valley 2008-2028

SUMMARY OF REPRESENTATIONS received on Regulation 18 Issues and Options Consultation document and Draft Proposals Map

Consultation held between 26th August and 7th October 2016

(Regulation 17 Consultation Statement) April 2017

Forward Planning: Housing and Regeneration Department

Ribble Valley Borough Council



PROCESS: Involving Stakeholders in the consultation on the Regulation 18 Housing and Economic Development DPD

- 1.1 This document provides a summary of responses received during consultation undertaken at the Regulation 18 stage of preparation of Housing and Economic Development Development Plan Document (HED DPD). The consultation was held between 26th August 2016 and 5pm 7th October 2016. It represented the first stage in the production of the Housing and Economic Development DPD and provided the opportunity for public and stakeholder involvement at an early stage in the plan making process.
- 1.2 The preparation of statutory development plans must meet the requirements set The Town and Country Planning (Local Planning) (England) Regulations 2012 (as amended). These require that the local planning authority (i.e. Ribble Valley Borough Council) must notify persons and bodies (as specified in the Regulations) of the subject of a local plan it proposes to prepare; and invite each of them to make representations about what the local plan of that subject ought to contain¹. In this case, the relevant plan is the Housing and Economic Development DPD and the accompanying Draft Proposals map. The Regulations also require that the local planning authority in preparing the plan must take into account any representations made to them in response to this requirement.²
- 1.3 Pursuant to these regulatory requirements, Ribble Valley Borough Council (the Council) provided the opportunity for any organisations or persons in or out of the borough to submit representations in response to consultation on the Housing and Economic Development Issues and Options and accompanying Draft Proposals Map process during a 6 week period of consultation period between 26th August and 7th October 2016 by:
 - making all consultation documents including the HED DPD Issues and Options report, the draft Proposals Map, the accompanying Sustainability Appraisal Scoping Report and the 'call for sites' submission forms available for public viewing at:
 - o the Council Offices. Clitheroe:
 - on the Council's website;
 - o all libraries in the borough;
 - Longridge Civic Hall; and
 - o the Station Buildings in Longridge. (see Appendix 1)
 - Providing press releases in the local press, including the Clitheroe Advertiser and Times, and the Longridge News (see Appendix 1)
 - Discussing the document at the Registered Providers liaison meeting chaired by RVBC Housing Strategy Officer on 27th September (see agenda as set out in Appendix 1)

¹ Town and Country Planning (Local Planning)(England) Regulations 2012; Regulation 18(1)&(2)

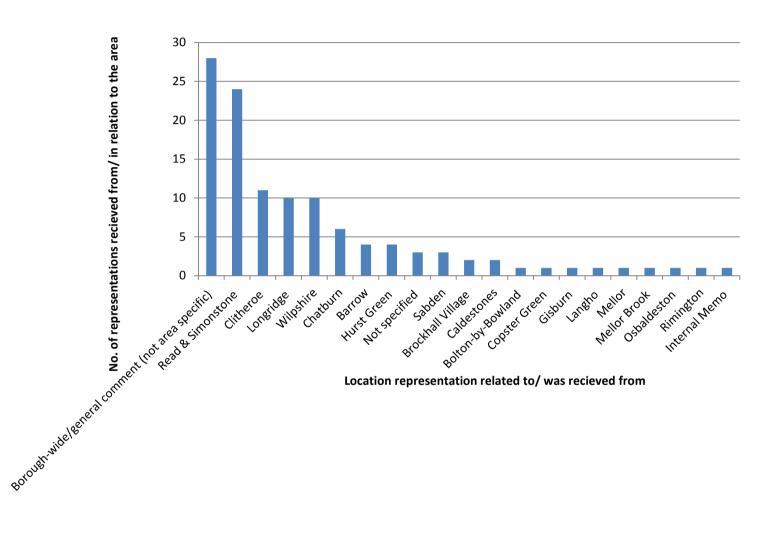
² Town and Country Planning (Local Planning)(England) Regulations 2012; Regulation 18(3)

- 1.4 Arising from background work, topic papers and other evidence, the Council produced a Regulation 18 Issues and Options report and accompanying draft Proposals Map which together set out a range of matters, issues and options on which views and feedback were sought during the consultation. This approach ensured that representations remained focused, providing a clear indication of the issues and options that the HED DPD should focus upon. A limited "call for sites" exercise was also undertaken to provide the opportunity to suggest additional or alternative sites to meet outstanding needs for housing, employment or retail requirements as set out in the Issues and Options report. A Sustainability Appraisal Scoping report was also made available.
- 1.5 This Summary of Representations document satisfies Regulation 18 (3) of the Town and Country Planning (Local Development) (England) Regulations 2012 (and any subsequent amendments) which requires that "in preparing the local plan, the local planning authority must take into account any representation made to them in response to invitations under paragraph (1)". The Council also considers that it has met the requirements in relation to the bodies and persons to be notified of the plan's preparation and invitation to make representations about what the plan ought to contain. It did this by notifying and inviting representations from a wide range of specific and general consultation bodies and residents or other persons carrying on business in the local planning authority's area as set out at Regulations 2 and 18(2) of the above mentioned Regulations.
- 1.6 It is important to remember that, in accordance with the regulations, the invitation to make representations at the Regulation 18 stage relates to what issues and information the HED DPD should contain and therefore changes to approach in future HED DPD production will only be affected by representations which relate to content or queries of soundness. All representations which relate to the proposed content of the HED DPD will be considered and information included in the Regulation 19 Housing and Economic Development Plan (HED DPD) preferred option, where appropriate.
- 1.7 For the avoidance of doubt in this summary of consultation document, all representations have been used to formulate this summary, however only representations which relate to the proposed content of the HED DPD will be considered and information included in the Regulation 19 Housing and Economic Development Plan preferred option, where appropriate.

2. Key information from the consultation process

- 2.1 The consultation on the Regulation 18 HED DPD took place between 26th August and 7th October 2016. The Council received formal representations from 114 respondents. These were received by email and letter, or handed in directly to the Council Offices. In addition, 33 potential alternative allocation sites were submitted in response to the 'call for sites'.
- 2.2 In locational terms (see table and graph at para 2.4) the majority of representations were made by respondents based outside of the borough and were generally made by Developers/Agents on behalf of landowners. This majority of representations are not area specific; rather they made broad comments about the overall approach of the consultation document. More on this issue raised is set out later in this document.
- 2.3 The second highest number of representations (24 or just over 20% of representations submitted) was received from those resident in or concerned Read and Simonstone. The majority of these comments were very similar in content to one another and many appeared to result from a recently refused planning application on the parcel of land in Read known Many of these also gave support to a as 'Hammond Ground'. representation made by a planning agent on behalf of the Hammond Ground Residents Group. It is likely that the planning application has generated the high response level from this defined settlement, rather than concerns over the content of the document or draft Proposals Map. Indeed, all of these responses stated their support of the approach set out in the HED DPD, as no further housing allocation is proposed in Read and Whilst prompted by the planning application, these Simonstone. representations have nevertheless been considered as part of this Regulation 18 process as they cannot be viewed in isolation to the strategic planning process.
- 2.4 Representations were received from, or relating to the following areas/ settlements (number of responses received is given in brackets):

Borough- wide/general comment (not area specific) (28)	Hurst Green (4)	Gisburn (1)
Read & Simonstone	Not specified (3)	Langho (1)
(24)		
Clitheroe (11)	Sabden (3)	Mellor (1)
Longridge (10)	Brockhall Village (2)	Mellor Brook (1)
Wilpshire (10)	Caldestones(2)	Osbaldeston (1)
Chatburn (6)	Bolton-by-Bowland (1)	Rimington(1)
Barrow (4)	Copster Green (1)	Internal Memo (1)



2.5 Defined settlements from were no representations were received:

Billington	Ribchester
Chipping	Sawley
Downham	Slaidburn
Dunsop Bridge	Tosside
Grindelton	Waddington
Holden	West Bradford
Newton	Wiswell
Pendleton	Worston

- 2.6 Those settlements set out at para 2.5 are all Tier 2 Settlements (as defined in the adopted Ribble Valley Core Strategy), and are areas where no allocations are proposed for housing or employment land.
- 2.7 A breakdown of the various different groups of respondents from whom representations were received shows that the 41% of representations were received from private individuals/ members of the public. Planning agents/consultants/developers accounted for 29% of all representations received, the second highest number of representations. Specific consultees accounted for 21% of responses and Interest groups/other organisations accounted for the final 9%.
- 2.8 Although the consultation was formulated to generate feedback on the issues and options raised within the report and the draft Proposals Map, there were only a few responses which made comments directly on the proposed options for allocations. A significant number received gave valuable feedback on the draft Proposals Map. In some instances, further field-based work is required in relation to these representations; however the majority made can be fed straight back into the final version of the Proposals Map.

Draft Proposals Map

- 2.9 The consultation sought feedback on the draft Proposals Map. This was updated from the Districtwide Local Plan proposals map to reflect up to date evidence and matters including:
 - Draft town centre boundaries for Clitheroe, Longridge and Whalley;
 - Draft Principal Shopping Frontages in Clitheroe;
 - The proposed Clitheroe Market Redevelopment Area;
 - Existing open spaces;
 - Draft Settlement Boundaries;
 - Housing sites with planning permission
 - Existing employment commitments and existing employment areas
 - The updated policy background established within the adopted Core Strategy, including the designation of the strategic site at Standen.
- 2.10 The following designations and constraints were also shown in the draft Proposals Map:
 - Flood risk areas
 - SSSI's
 - Local Nature Reserves

- Ancient Woodlands
- Special Areas of Conservation
- Special Protection Areas
- Biological heritage Sites
- Local Geodiversity Sites
- Scheduled Ancient Monuments
- Conservation Areas
- Historic Parks and Gardens
- Protected railway Station sites
- Mineral Safeguarding Areas
- AONB
- Green Belt
- 2.11 There was a variety of specific comments in response to matters on the draft Proposals Map (and inserts); some supportive of specific boundary lines whilst others suggested amendments. Most related to either draft settlement boundaries or existing open spaces. A small number of representations sought Green Belt adjustments but it is outside the scope of the DPD to change the Green Belt. Others suggested a new designation based on heritage issues around one particular site at Hammond Ground in Read (as discussed in section 2.3). Further detail on these issues is set out below.

Settlement Boundaries

- 2.12 As set out in the consultation document, the draft settlement boundaries have been formulated in line with the methodology in the background topic paper. Five respondents, of which 80% of those were developers, questioned the approach taken in some specific locations, considering that they were too tightly drawn and should be more flexibly placed to allow for future infill plots to accommodate future housing.
- 2.13 Eleven respondents wished for particular sites (other than the proposed allocation sites set out in the consultation report) to be promoted for development and to be included within the settlement boundaries.
- 2.14 In more detail, 3 representations were made suggesting that the settlement boundary for Hurst Green be aligned with the Conservation Area boundary and also suggested that certain areas of development around the settlement be brought within the boundary. 18 representations specifically supported the Read and Simonstone settlement boundary and 3 responders supported the Chatburn boundary. Apart from the above, there were 4 individual comments seeking boundary adjustments to other settlements

Open Spaces

2.15 Another issue where a number of representations were received regarding the draft Proposals Map related to open spaces. Individual suggestions were made to add other suggested existing open spaces into Wilpshire, Brockhall and Clitheroe while there were objections to the open space designation of two sites, one in Sabden and another in Clitheroe.

2.16 It was also suggested that there should be designation of proposed open spaces present in a variety of permissions on committed but as yet undeveloped housing sites in Clitheroe, Longridge and elsewhere. Also one response suggested that the Primrose Lodge site in Clitheroe site should be designated as Open Space.

Green Belt

2.17 One responder stated that the Green Belt boundary should be adjusted in the Simonstone area to reconcile it with a permission boundary, while two others suggested sites be removed from the Green belt, one of which involved the promotion of the site for future development.

Miscellaneous

- 2.18 Three comments were made suggesting that the graphical placement of some policy codes on the maps should be adjusted to make them easier to read and remove any ambiguity. One comment pointed out inaccurate codes in two settlements. These issues will be given due consideration prior to Regulation 19 and the publication of a final Proposals Map.
- While arguably not comments specifically about the maps, there were two other issues which emerged from responses to them. As touched upon previously, one issue involved several responders in Read and related to their feeling that the Hammond Ground site immediately to the west of the boundary be given additional heritage/landscape protection in addition to its current Open Countryside location. This would require the introduction of a new designation. The Stonyhurst Estate also responded considering that the area be also given a specific heritage related designation.

 Representations relating to the potential Housing and Employment Land allocation options

HOUSING LAND ALLOCATIONS

Representations relating to the potential housing land allocation options

In relation to housing land allocations, 9 potential allocations were put out for consultation, three in each of the settlements where a residual housing requirement remained. These were Chatburn, Mellor and Wilpshire. These options were used as a basis for stimulating debate and focusing discussions with consultees regarding what preferred options for land allocation should be. The nine potential housing allocation options presented were as follows:

WILPSHIRE1- Vacant land to the east of Vicarage Lane

WILPSHIRE2- Land off the Hawthorns, Wilpshire

WILPSHIRE3- Land at Wilpshire (Safeguarded land within the DWLP)

MELLOR1- Field Adj. to Methodist Church, Mellor Lane, Mellor

MELLOR2- Field adj. to 24 Mellor Lane, Mellor

MELLOR3- Field adj. to 22a Mellor Lane, Mellor

CHATBURN1- Land off Downham Road, Chatburn

CHATBURN2- Land to the rear of 13 Ribble Lane, Chatburn

CHATBURN3- Garage units off Ribblesdale View and Sawley Road, Chatburn

<u>Please note:</u> the maps of these sites presented in the HED DPD are included in Appendix 2 of this report for information purposes.

WILPSHIRE

- 3.2 From all of the options presented in the consultation document, the most support was shown for potential housing allocation site 'WILPSHIRE3-Land at Wilpshire (safeguarded land within the DWLP)'.
- 3.3 Comments received relating to this site indicated that respondents felt:
 - this site offers a larger area for building, and therefore minimising disruption during the construction phase. In addition the site offers building for more immediate and future needs.
 - the site could accommodate current and future needs.
 - there is existing, straightforward access for both construction and for future residents, with services close by.

- The site is close to sustainable transport (rail and bus services) and the main road and motorway network
- The site has the potential to bring forward a mix of types, size and tenure
- The site could deliver improved facilities such as play areas and open space
- The site has been safeguarded for the purposes of future development needs throughout the life of the DWLP and would not involve the development of Green Belt land.
- The site is available for immediate development.
- There are no known significant constraints and therefore a developable scheme could be produced taking account of the pylons, water mains, gas easements and wayleaves.
- Wilpshire is a Tier 1 settlement, can accommodate development and is in a sustainable location being in close proximity to primary schools, rail, main road, bus services, employment opportunities, local shops and recreation facilities.
- The site is in single ownership with developer interest and a potential delivery partner
- The site is developable from a technical, perspective and would widen the housing offer in Ribble Valley
- The site was allocated as safeguarded land for future development within the DWLP.
- Comments were also received in relation to the ecological/ habitat features of the site.
- 3.4 In terms of considering whether the site should be taken forward, representations received highlighted that if this site were to be allocated, an ecological survey (and potentially a National Vegetation Classification NVC) would be required and measures to avoid damage and disturbance would need to be incorporated into any planning consent for the site. There were also representations received which stated that they would like to see this allocation site reduced in size and partly included within the Green Belt designation, as well as tree planting taking place with open space designated to ensure a clear separation between Wilpshire and Blackburn.
- 3.5 Further representations were received which requested that the site should be located within the revised settlement boundary.
- 3.6 In relation to both WILPSHIRE2 and WILPSHIRE3, a small number of specific objections were made with concerns relating on the whole to narrow access, car parking issues and un-adopted roads. It was stated in representations that neither site is considered to be able to fulfil the residual housing requirements single headedly and therefore the disruption to local residents in the area would be greater than if only WILPSHIRE3 were to be developed.
- 3.7 In terms of site WILPSHIRE1 only, a representation was received which stated that an ecological survey would be required which includes a Phase 1 habitat survey and potentially a National Vegetation Classification (NVC) survey.

MELLOR

3.8 Turning to the settlement of Mellor, the only representation received in relation to site MELLOR 1, related to the ecological/ habitat features of the site. No other representations were received in relation to this site or either of the other two potential allocation options in Mellor (site MELLOR2 or site MELLOR3).

CHATBURN

- 3.9 In relation to Chatburn, the only representations received related to the ecological aspects of the sites. In terms of site CHATBURN1, a representation was received which stated that the site appears to support trees and therefore a detailed tree survey would be required, including an assessment of the potential for the trees to support bat roots.
- 3.10 In relation to site CHATBURN2, a representation was received which stated that according to the Phase 1 habitat survey for the District, the site boundary includes areas of semi-natural broadleaved woodland. An ecological survey would be required, which should include a Phase 1 habitat survey, and, if the site still supports semi-natural woodland, a NVC survey to determine whether or not the woodland is a habitat of principle importance in England and subject to Section 41 of the NERC Act 2006. A further representation was received in relation to this site which highlighted that the site is adjacent to a historical landfill (along the western border).
- 3.11 No representations were received in relation to potential allocation site CHATBURN3.
- 3.12 Whilst not site specific, a representation was received which stated that 'any allocations' for development would need to take account of possible impacts on the interest features of designated sites by way of water pathways. This response is noted in moving forward to the Regulation 19 HED DPD as well as the Sustainability Appraisal (SA)/ Habitats Regulation Assessment (HRA).

Call for sites process

- 3.12 In addition to presenting potential housing and employment allocation options, as part of the consultation the Council requested that reasonable alternative sites (in the three settlements of Chatburn, Mellor and Wilpshire were there was an outstanding residual requirement) be submitted if considered necessary. The scope of this related to housing, employment and retail development sites in Longridge and Whalley.
- 3.13 There were 33 sites in total submitted through this 'call for sites' process. 25 for residential use, 4 for employment use and 4 for mixed employment and residential use. The majority of these did not relate to the areas where allocations are needed. Only one alternative site was submitted through the call process in Wilpshire, however in Chatburn, 2 alternative sites were submitted (both through Planning Agents on behalf of the landowner). Whilst one of these sites in Chatburn already has planning

- permission, the agent has submitted it through this process as they wish to see the site enlarged. An alternative site was also submitted in Mellor.
- 3.14 Whilst the Regulations only require that 'reasonable' alternative sites require SA testing (i.e. those located in/ or around the 3 settlements where a residual requirement remains), all of the sites received have been sent to Arcadis for SA testing for the purposes of completeness. More on the Sustainability Appraisal process is given in section 4 of this report.
- 3.15 Whilst this section has looked at the representations received on the potential housing allocations, section 5 deals with other issues related to housing during the consultation.

EMPLOYMENT LAND ALLOCATIONS

Representations relating to the potential employment land allocation options

3.15 The potential proposed Employment Land allocations are shown in the blue box below:

EMPLOYMENT ALLOCATION OPTION 1 – Land ay Sykes Holt, Mellor

EMPLOYMENT ALLOCATION OPTION 2- Land at Grimbaldeston Farm, Longridge

EMPLOYMENT ALLOCATION OPTION 3 - Land at Higher College Farm, Longridge

EMPLOYMENT ALLOCATION OPTION 4- Land at TIME Technology Park, Simonstone

<u>Please note:</u> the maps of these sites presented in the HED DPD are included in Appendix 3 of this report for information purposes.

- 3.16 There were a small number of representations made on proposed potential employment allocation sites, and in comparison to the number of representations received relating to housing allocations, this was significantly lower.
- 3.17 Whilst there was no clear 'preferred' site, an element of support was noted for all of the proposed employment allocations and for sites to be promoted along the A59 corridor. The issues and options document did not specifically promote a potential allocation site along this corridor (other than potential employment allocation option 1- Land at Sykes Holt), this is because Barrow Brook is identified within the adopted Core Strategy as a strategic employment site, and therefore is adopted policy which does not need to be repeated within the HED DPD.
- 3.18 In terms of objections, most of those (of the very small number of reps received relating to employment) were in relation to potential employment allocation site 3, Land at Higher College Farm, Longridge. The main concerns related to access to the site along with some flooding concerns. The site however did not just attract objection, with the Town Council in particular stating that principle of the land being earmarked for employment/ commercial development in Longridge (subject to all planning considerations) would be acceptable, but they reiterated their concerns of traffic and flood issues which should be carefully considered and dealt with during the planning process. The sites proposed in Longridge are sites 2 and 3 (Land at Grimbaldeston Farm and Higher College Farm). Support for an enlarged site in this location was also given to allow for mixed employment uses. The site was considered by the respondent to be available, suitable and developable in the plan period, which they state is supported by evidence base documents and independent technical studies. They also state that the enlarged site has scope to deliver highway and education benefits.

- 3.19 One representation received stated that they considered the approach of meeting the full employment needs would not be effective in delivering the right amount of development. However, the objectively assessed employment needs were determined as part of the Core Strategy which has been independently examined and found sound and are therefore effective in delivering development.
- 3.20 In relation to proposed Employment Allocation option Site 1- Land at Sykes Holt, comments received showed that the site is adjacent to a historical landfill site and that the Phase 1 Habitat Survey of the District shows the site as being adjacent to an area of semi-natural broadleaved woodland, which was target noted, the site itself comprising amenity grassland and neutral grassland. A pond is also shown on the plan of the site. An ecological survey is required, which should include a survey of the pond, a Phase 1 habitat survey and, if the site still supports semi-improved natural grassland, a NVC survey to determine whether or not the site supports any habitats of principle importance in England and subject to Section 41 of the NERC Act 2006. Any planning consent must take measures to avoid damage and disturbance to the watercourse and associated clough woodland.
- 3.21 As expected, support for the site from the agent acting on behalf of the landowner was received, and with it a commitment to bring forward a planning application for the site. A planning application has since been received for the 'conversion of listed building to heritage Centre and development of new office building, craft brewery, garage and stabling with associated car park and operational development' (application number 3/2016/0962 & 3/2016/0963, received October 2016). This application remains undetermined at the time of writing this report.
- 3.22 As a result of the planning application having been submitted, if this application is approved then the site would effectively become a committed employment site and could no longer be promoted as a potential allocation. More on this will be set out in the regulation 19 stage report, by which stage a decision is likely to have been made on the current planning application.
- 3.23 In relation to proposed Employment Allocation Option Site 4 (land at TIME technology Park), information received during the consultation states that the Phase 1 Habitat Survey of the District mapped the site as semi-improved neutral grassland. An ecological survey would be required, which should include a Phase 1 habitat survey and, if the site still supports semi-improved neutral grassland, a National Vegetation Classification (NVC) survey would be needed to determine whether or not the grassland is a habitat of principle importance in England and subject to Section 1 of the NERC Act 2006.
- 3.24 Whilst this section has looked at the representations received on the potential economic and employment land allocations, section 5 deals with other issues related to employment during the consultation.

4. Sustainability Appraisal Scoping Report

Sustainability Appraisal (SA) Scoping Report

- 4.1 The Sustainability Appraisal Scoping report was produced by consultants on behalf of the Council by, Arcadis Ltd, who undertook similar work for the now adopted Core Strategy. There is a statutory requirement to publish the SA Scoping report for a 5 week period, and ensure that it is made available for comment. The SA Scoping report was published alongside the Issues and Options document and draft Proposals Map and was made available for comment over the same period (26/08/16 07/10/16).
- 4.2 There were 9 representations received in relation to the SA Scoping Report. Three of these were received from the statutory consultees (Environment Agency, Natural England and Historic England) and the remaining six came from Planning agents/ Developers (on behalf of land owners), private individuals and interest groups/ other organisations.
- 4.3 In terms of what these responses contained, they mostly related to supporting the content of the Scoping report or requests to expand the plan objectives included.
- 4.4 All of the representations relating to the SA Scoping have been sent to Arcadis Ltd for their consideration and, where appropriate, incorporation into the next stage of the SA process.
- As discussed, the consultation involved a 'call for sites' exercise, wherein potential alternative options for housing and economic purposes could be submitted. In total, 33 sites were submitted. Whilst the SA is only required to assess those which are considered 'reasonable' alternatives, the Council has taken the decision to ensure the SA testing process is applied to all 33 of these site submissions. The results of this options testing will feed into the next stage of the SA process, which will be the publication of the SA report. This will be published and made available for comment alongside the Regulation 19 stage of the HED DPD (the 'preferred option' report).

5. Other issues raised during the consultation

Representations relating to the Issues and Options consultation document

- Just under three quarters (73%) of those representations made that were applicable (i.e. related to the consultation scope) were made on the content of the Issues and Options document. There was a broadly similar level of support and objection to the document and of these representations a few of these will require action to be taken by the LPA prior to the Reg 19 stage.
- 5.2 One of the issues which has been raised is that of 'soundness'. This is a fundamental issue in formulating the DPD. To be deemed 'sound', a DPD should be JUSTIFIED, EFFECTIVE and consistent with NATIONAL POLICY. "JUSTIFIED" means that the document must be founded on a robust and credible evidence base and be the most appropriate strategy when considered against the reasonable alternatives. "EFFECTIVE" means that the document must be deliverable, flexible and able to be monitored. The soundness of a DPD is considered as part of the Examination in Public.
- 5.3 One of the key issues which was raised during the consultation, related to soundness. Whilst only 4 consultees used specific terminology and referred to the document running the risk of being 'unsound', there were a number of representations received which questioned the overall approach taken by the Council in the DPD in terms of planning for housing and economic development delivery over the plan period.
- 5.4 The basis for the approach is that the Core Strategy provides the strategic policy framework for the plan period. This includes determining the overall levels of housing and employment land provision to be achieved in the plan period (2008-2028). These are 5,600 dwellings and and additional 8 hectares of land respectively. The issues and Options document sets out that, taking account of developments and commitments to date in the plan period, there remains only relatively small residual requirements for both housing numbers and employment land left to be delivered in the borough in the remainder of the plan period (i.e. up to 2028). This is due to significant levels of planning permissions being granted.
- As a result, in relation to housing, the Issues and Options DPD seeks to make specific housing allocations in the settlements of Chatburn, Mellor and Wilpshire only, where there is a residual requirement for housing. These are all Tier One settlement to which the Core Strategy directs only a relatively small amount of housing. In terms of the Principal settlements, there is only a residual requirement in Longridge. As this was small in relation to the total for the settlement (23 out of the adjusted total of 960) it was considered that it would be met through windfall developments rather than making a specific allocation.
- 5.6 A number of the representations received have challenged this approach, and considered it to be unsound approach and unlikely to deliver the identified requirements; it effectively treats the housing requirement as a

maximum or ceiling. Instead respondents consider it should be treated as a minimum with a need for further increased provision to ensure that the Core Strategy requirements are met in full; the Core Strategy itself refers to "at least 280 per year" and treating the figures as a minimum target. Respondents cite the need for flexibility and resilience in plans to ensure delivery of housing; the maintenance of an adequate five year supply of sites; over reliance on all commitments delivering in the plan period (in particular some large sites including the Strategic Site at Standen) and also point to the current shortfall in delivery to date as all supporting increased provision.

- 5.7 To contribute to this, a number of respondents, (usually agents on behalf of the landowners and developers) suggested that there should be additional allocations and/or a buffer of reserve sites amounting to 20% above the overall requirement in order to meet overall requirements, ensure a continuous five year supply and guard against under-delivery. The notion of a 20% reserve/buffer is in line with the recommendations of the Local Plans Expert Group³ (LPEG) (March 2016) which is still being considered by the Government.
- In most cases, the representations also included suggestions of specific sites for allocation for housing or as a reserve of sites to meet the perceived shortfall. In addition some referred to the need for Settlement Boundaries to be drawn more flexibly to allow for infill and rounding off and there were calls for a wider range of sites to be identified in sustainable locations.
- 5.9 Further points made in relation to housing matters are that: additional flexibility is needed in view of the Council's commitment to reviewing housing requirements within five years from adoption of the Core Strategy; and that such a review be undertaken now. Elsewhere there is disagreement with the approach of not making a specific allocation in Longridge. One respondent considers that the HED DPD consultation should include a housing trajectory and there is no information about delivery in terms of housing mix over and above the market/affordable mix so it is not known whether housing needs are being met.
- 5.10 In addition, specific responses refer to the under-provision of affordable housing in the plan period to date. There is reference to the level of affordable housing identified in the SHMA (404 dwellings) in comparison with the overall requirement of 280 dwellings per year and that the housing requirement in the adopted Core Strategy does not reflect the Satnam Judgment. Also It is considered that there is an over reliance on existing permissions; which if they not deliver will compromise meeting identified needs. Funding and viability issues are also cited as affecting the delivery of affordable housing. It is suggested by some that further sites are likely to be needed to boost delivery of affordable housing.
- 5.11 These matters will be key issues for the Council to address. The overall approach is a strategic issue which, in line with legislation, is determined through the Core Strategy. The consultations and examination of these

_

³ https://www.gov.uk/government/uploads/system/uploads/attachment_data/file/508345/Local-plans-report-to-governement.pdf

issues was discussed at length during the formulation of the Core Strategy, which has been found sound through independent examination and subsequently adopted. Therefore, the Core Strategy determines the overall Development Strategy and strategic approach in relation to both levels of housing and economic development in the borough and the HED DPD must be (and RVBC considers that it is) in line with this methodology.

- 5.12 A planned over provision of 20% would amount to 1120 dwellings within the borough over and above the objectively assessed need of 5600. The notion of 20% is derived from the recommendations of the Local Plan Expert group; it is not a matter of national planning policy nor does it constitute government advice at this stage.
- 5.13 Similarly, a small number of responses expressed a wish to change issues that have been determined by the Core Strategy, such as wording of policies and Key Statements. Other requests for change lay outside of the scope of the consultation.
- 5.14 One representation considered that the HED DPD, Proposals Maps and Sustainability Appraisal Scoping report do not take account of the impacts on the ecological networks or reflect the work undertaken by the Lancashire Environment Records Network and the Lancashire Wildlife Trust to produce ecological networks maps. These are requirements of the NPPF. The work undertaken to map ecological networks has reached a certain stage and was published after adoption of the Core Strategy. Some elements of the ecological networks are included in the adopted policies and on the draft Proposals Map i.e. the designated sites. The remaining elements, stepping stones and corridors, which do not have specific designation, would probably be covered by policies EN4 and DME3 generally and a possible way forward may be to prepare a Supplementary Planning Document to address these remaining matters. The Sustainability Appraisal Scoping Report includes an objective "to protect and enhance biodiversity" and the sub objective "to protect and enhance habitats and wildlife corridors". This matter will be addressed further through the Development Management process.
- 5.15 In terms of infrastructure providers, there were no representations received which highlighted any provision constraints. The Council intends to continue close liaison with these providers, and understands its Duty to Co-operate on these matters. Whilst they had no concerns at Reg 18 stage, a commitment has been to United Utilities that the Council will meet with the organisation before progressing to preferred options stage.

6. Next stages

- 6.1 The next stage in producing the HED DPD is to undertake Sustainability Appraisal testing of the options presented and the 33 alternative options that have been submitted during the consultation 'call for sites' process. Sustainability testing asses each of the potential housing and employment land options in terms of their social, economic and environmental sustainability, through a set of SA Objectives and sub-objectives. Where necessary or appropriate mitigation solutions will be presented and an overall 'residual score' reached. Any uncertainty on this will be ranked as being low, medium or high, and impacts that timing may have on delivery is also set out in terms of the possible impacts this may have on site information SA objective or sub-objective. This will be categorised as being either 'short', 'short-medium', 'medium', 'medium- long' or 'long' term.
- 6.2 Following the consultation and the Sustainability Appraisal testing, the housing and employment land options which are found to be the preferred option will be evidenced and taken forward to form the basis of the housing and employment land allocations for the borough in the Regulation 19 HED DPD report. It is the information that will be set out in this stage document which will be presented at Submission Stage, along with any comments received on this during the Reg 19 consultation.
- 6.3 The Regulation 19 report will be the first time that the allocation sites for housing and employment land will be set out, as the process moves on from the Regulation 18 scoping, or issues and options gathering stage. The Reg 19 HED DPD will not be the final version as consultation at that stage will allow for a further minimum 6 week public consultation period, prior to a submission (Regulation 22) stage of the document being produced. Comments will again be invited on this version of the document, which will be considered, along with the HED DPD document and the final proposals map, by an Independent Inspector at an Examination in Public.

APPENDIX ONE: EVIDENCE OF REGULATION 18 CONSULTATION

The following information provides evidence of the consultation that took place at Regulation 18 stage.

A copy of this letter was sent to everyone on the Council's LDF consultation database.



RIBBLE VALLEY BOROUGH COUNCIL

please ask for: Forward Planning direct line: 01200 425111

e-mail: Issuesandoptions2016@ribblevalley.gov.uk

my ref: HEDDPDIssues&Options2016

your ref:

date: 26th August 2016

Council Offices Church Walk CLITHEROE Lancashire BB7 2RA

Switchboard: 01200 425111 Fax: 01200 414488 www.ribblevalley.gov.uk

Dear Sir or Madam,

Ribble Valley Housing and Economic Development – Development Plan Document (DPD) (Issues and Options) & Draft Proposals Map Consultation

I am writing to you as over the past few years, you, or your organisation, has expressed an interest in being consulted on the development of new planning policy that may have implications for the area in which you live or how you provide or access services. The Council proposes to produce a Housing and Economic Development DPD. You are invited to comment on the issues to be covered and if there are any additional matters it should embrace.

In December 2014 the Ribble Valley Core Strategy was formally adopted and forms the basis for planning decision making within the borough.

The next stage in the plan preparation process is for the Council to develop a Housing and Economic Development DPD which primarily looks to allocate land for housing and for economic development purposes. The plan will also update other development constraints and designations. The first stage in this process (Regulation 18 -Issues and Options) is now available for consultation along with an updated Draft Proposals Map which incorporates work that has been undertaken on retail/ town centre boundaries, existing open space designations and revised settlement boundaries. All of this work will be used in the preparation of a DPD which, along with the Core Strategy, will be used to determine planning applications within the Borough.

The Issues and Options document and the draft Proposals Map are now available for consultation and can be viewed on the Planning Policy pages of the Ribble Valley website. There is a link to this page from the Council's homepage for ease.

Alternatively, the documents can be viewed during normal opening hours at:

Planning reception, Level D The Council Offices Church Walk Clitheroe BB7 2RA

Please telephone 01200 425111 to arrange an appointment if you wish to discuss these documents with an Officer.

Chief Executive: Marshal Scott CPFA Directors: John Heap B.Eng. C. Eng. MICE, Jane Pearson CPFA They will also be available at the following libraries during their normal opening hours:

- Chatburn Library, Sawley Road, Chatburn
- Clitheroe Library, Church Street, Clitheroe
- Longridge Library, Berry Lane, Longridge
- Mellor Library, St Mary's Gardens, Mellor Read Library, Jubilee Street, Read
- Whalley Library, Abbey Road, Whalley.

In addition the documents will be available to view at the following locations during their normal opening hours:

- Longridge Civic Hall; and
- The Station Buildings, Longridge

Copies of documents can be made available at a charge. Please ask for further information.

Comments on the documents can be emailed Issuesandoptions2016@ribblevalley.gov.uk or sent by post to Issues and Options 2016 consultation, Forward Planning, Council Offices, Church Walk, Clitheroe, Lancashire, BB7 2RA.

The closing date for comments is 5pm 7th October 2016

If you do not wish to be consulted on the LDF process in the future, please let us know so we can remove your details from our consultation database.

If you have any queries, please contact the Forward Planning section via the details above.

Yours sincerely

Colin Hirst

Head of Regeneration and Housing.

Copy of letter sent out to Parish Councillor's



RIBBLE VALLEY BOROUGH COUNCIL

please ask for: Forward Planning direct line: 01200 425111

e-mail: Issuesandoptions2016@ribblevallay.gov.uk

my ref: HEDDPDIssues&Options2016

your ref;

date: 26th August 2016

Council Offices Church Walk CLITHEROE Lanceshire BB7 2RA

Switchboard: 01200 425111 Fax: 01200 414488 www.ribblevalley.gov.uk

Dear Parish Clerk.

Ribble Valley Housing and Economic Development – Development Plan Document (DPD) (Issues and Options) & Draft Proposals Map Consultation

I am writing to notify you that the Council is developing new planning policy that may have implications for your area. The Council proposes to produce a Housing and Economic Development DPD. You are invited to comment on the issues to be covered and if there are any additional matters it should embrace.

In December 2014 the Ribble Valley Core Strategy was formally adopted and forms the primary basis for planning decision making within the borough.

The next stage in the plan preparation process is for the Council to develop a Housing and Economic Development DPD which primarily looks to allocate land for housing and for economic development purposes. The plan will also update other development constraints and designations. The first stage in this process (Regulation 18 -Issues and Options) is now available for consultation along with an updated Draft Proposals Map which incorporates work that has been undertaken on relativ town centre boundaries, existing open space designations and revised settlement boundaries. All of this work will be used in the preparation of a DPD which, along with the Core Strategy, will be used to determine planning applications within the Borough.

The Issues and Options document and the draft Proposals Map are now available for consultation. If have enclosed a copy of these for your attention. In addition, the documents can be viewed on the Planning Policy pages of the Ribble Valley website. There is a link to this page from the Council's homepage for ease. I also enclose copies of a notice that I would ask you to display in the Parish.

Alternatively, the documents can be viewed during normal opening hours at:

Planning reception, Level D RVBC The Council Offices Church Walk Clitheroe BB7 2RA

Please telephone 01200 425111 to arrange an appointment if you wish to discuss these documents with an Officer.

Chief Executivs: Warshal Scott CPFA Directors: John Heap B.Eng. C. Eng. MICE, Jane Pearson CPFA They will also be available at the following libraries during their normal opening hours:

- Chatburn Library, Sawley Road, Chatburn
- Clitheroe Library, Church Street, Clitheroe Longridge Library, Berry Lane, Longridge Mellor Library, St Mary's Gardens, Mellor

- Read Library, Jubilee Street, Read
- Whalley Library, Abbey Road, Whalley.

In addition the documents will be available to view at the following locations during their normal opening hours:

- Longridge Civic Hall; and
- The Station Buildings, Longridge

Copies of documents can be made available at a charge. Please ask for further

to Issuesandoptions2016@ribblevalley.gov.uk or sent by post to Issues and Options 2016 consultation, Forward Planning, Council Offices, Church Walk, Clitheroe, Lancashire, BB7 2RA.

The closing date for comments is 5pm 7th October 2016

Please also note that we will not formally acknowledge responses and will only contact you if we need further clarification.

If you have any queries, please contact the Forward Planning section via the details above.

Yours sincerely

(1. fl. 8.

Colin Hirst

Head of Regeneration and Housing.

Copy of letter sent to Borough Councillor's



RIBBLE VALLEY BOROUGH COUNCIL

please esk for: Forward Planning direct line: 01200 425111

e-mail: Issuesandoptions2016@ribblevalley.gov.uk

mv ref: HEDDPD(ssues&Options2018

your ref:

date: 26th August 2016

Gouncil Offices Church Walk GLITHEROE Lancashire 687 2RA

Switchboard: 01200 425111 Fax: 01200 414488 www.ribblevalley.gov.uk

Dear Councillor,

Ribble Valley Housing and Economic Development - Development Plan Document (DPD) (Issues and Options) & Draft Proposals Map Consultation

As you will be aware, in December 2014 the Ribble Valley Core Strategy was formally adopted and forms the basis for planning decision making within the borough.

The next stage in the plan preparation process is for the Council to develop a Housing and Economic Development DPD which primarily looks to allocate land for housing and for economic development purposes. The plan will also update other development constraints and designations. The first stage in this process (Regulation 18 -Issues and Options) is now available for consultation along with an updated Draft Proposals Map which incorporates work that has been undertaken on retail/ town centre boundaries, existing open space designations and revised settlement boundaries. All of this work will be used in the preparation of a DPD which, along with the Core Strategy, will be used to determine planning applications within the Borough.

The Issues and Options document and the draft Proposals Map are now available for consultation and can be viewed on the Planning Policy pages of the Ribble Valley website. There is a link to this page from the Council's homepage for ease.

Alternatively, the documents can be viewed during normal opening hours at:

Planning reception, Level D The Council Offices Church Walk Clitheroe BB7 2RA

Please telephone 01200 425111 to arrange an appointment if you wish to discuss these documents with an Officer.

They will also be available at the following libraries during their normal opening hours:

- Chatburn Library, Sawley Road, Chatburn
- Ciliheroe Library, Church Street, Clitheroe
- Longridge Library, Berry Lane, Longridge
- Mellor Library, St Mary's Gardens, Mellor

Chief Executive: Marchal Scott CPFA Directors: John Hosp B.Eng. C. Eng. MICE, Jane Pearson CPFA

- Read Library, Jubilee Street, Read
- Whalley Library, Abbey Road, Whalley.

In addition the documents will be available to view at the following locations during their normal opening hours:

- Longridge Civic Hall; and
- The Station Buildings, Longridge

Copies of documents can be made available at a charge. Please ask for further information.

Comments on the documents can be emailed to lssuesandoptions2016@ribblevalley.gov.uk or sent by post to Issues and Options 2016 consultation, Forward Planning, Council Offices, Church Walk, Clitheros, Lancashire, BB7 2RA.

The closing date for comments is 5pm 7th October 2016

If you do not wish to be consulted on the LDF process in the future, please let us know so we can remove your details from our consultation database.

If you have any queries, please contact the Forward Planning section via the details above.

Yours sincerely

fell-flore.

Colin Hirst

Head of Regeneration and Housing.

Compliment's slip with info pack sent to members of Planning and Development Committee

RIBBLE VALLEY BOROUGH COUNCIL RIBBLE VALLEY BOROUGH COUNCIL

26/8/16

With Compliments

Dear Councillor,

As a Member of the Planning and Development Committee, the Chair has requested that you receive a full set of all the consultation documents.

Therefore please find enclosed the following documents:

- · A folder containing the draft Proposals Map;
- The Issues & Options consultation report;
- · The Sustainability Appraisal Scoping report;
- · A copy of the 'call for sites' submission form; and
- · A covering letter providing details of the consultation

The consultation runs between 26^{th} August until 5pm on 7^{th} October.

Kind regards,

Forward Planning team.

Church Walk, Clitheroe Lancashira BB7 2RA

Tel: 01200 425111 Fax: 01200 414488 DX Clitherae 15157

Chiaf Executive: Marchel Scott CPEA Disectors: John Heap B. Eng. C. Eng. MICE Jane Pearliot CPEA

Posted 2rd Class 25/8/1

Invite email to Registered Providers liaison meeting

Diane Neville

From: Rachael Stott

Sent: 28 September 2016 13:26

To: Diane Naville Subject: agenda

From: Rachael Stott

Sent: 14 September 2016 12:26

To: Rachael Stott; Rachel O'Connor (Rachel O'Connor @svha.co.uk); loretta.haslam@svha.co.uk; Stephen Fell; Mason, Andrew (andrew.mason@communitygateway.co.uk); cgrimshaw@ribblevalleyhomes.org.uk; Rachael McEvoy (Rachael.McEvoy@yourhousinggroup.co.uk); Salma Arshad (Salma.Arshad@greatplaces.org.uk); Renea Cammish (Renea.Cammish@togetherhousing.co.uk); julie.viison@greatplaces.org.uk; dare.bolton@ribblevalleyhomes.org.uk; Lisa.Ashton@svha.co.uk; Salmantha.Elliott@adactushousing.co.uk

Subject: RVBC RP llason meeting - 27th Sept 10.30am

Hi All,

Hope you can attend the RP liaison meeting on 27th sept at 10.30am at Ribble Valley Homes offices see details below(there is a long stay carpark near the offices on Chester Ave BB7 2HR or there is parking on Booths opposite for max of 2 hours). Lattach a draft RV nominations policy for your comments and the agenda is as follows;

Agenda

Proposed RV nominations policy

Update on new schemes in the borough and current planning position.

Implication of Welfare reform and restriction of LHA rates for under 35yr olds from April 2018.

Happy to share register

If there is anything you would like to add to the agenda please let me know. Hope you are able to attend. Regards Rachael

Rachart Gust

Housing Strategy Officer Ribble Valley Borough Council Council offices Church Walk Clitheroe BB7 ZRA

Email; Rachael.stott@ribblevalley.gov.uk

01200 413235

RVH address details

Rachael State

Housing Strategy Officer Ribble Valley Borough Council Council offices Church Walk Clitheroe

BB7 2RA

Email; Rachael.stott@ribblevalley.gov.uk

01200 413235

1

Email to libraries on the borough relating to consultation

⊷)6anne Macholc

From:

Joanne Machold

Sent:

Subject:

23 August 2016 14:29

To:

'longridge.library@lancashlre.gov.uk'; 'whalley.library@lancashire.gov.uk';

'klltheroe.library@lancashire.gov.uk'; 'read.library@lancashire.gov.uk';

'chatburn.library@lancashire.gov.uk'; 'mellor.library@lancashire.gov.uk'

Ribble Valley Housing and Economic Development DPD & Draft Proposals Map:

Public Consultation 26th August - 5.00pm Friday 7th October 2016

Dear Librarians

I am seeking your continued support and assistance in making documents available for public consultation between the above dates as part of our statutory plan making process.

Your help at similar points in the past has greatly assisted the public consultation process.

I will ensure that a package of documents are delivered to the library on or before Friday 7th and should be grateful if you make them available. Any quartes that arise from members of the public can be made to the Council - full details included with the documents.

I thank you in anticipation for your help.

Kind regards

Joanne Machoto

Library evidence.

Housing and Economic Development DPD Consultation Library opening hours for delivering documents (info from LCC website, accessed 23/8/16)

Opening times show below:

Library	Wednesday	Thursday	Friday	To be delivered by:
Chatbum	closed	2.00-5.00pm And 5.30-7.00pm	closed	Lesley Helm
Clitheroe	9.00am -5.00pm	9.00am to 6.00pm	9,00am -5.00pm	Diane N/Phil Dagnali
Longridge	closed	9.30am-7.00pm	9.30am-7.00pm	Mellssa Thorpe
Mellor	1.00-6.00pm	closed	closed	Robert Major
Read	2.00-5.00pm And 5.30-7.00pm	2.00-5.00pm And 5.30-7.00pm	clased	Olwen Heap
Whalley	9.00am -5.00pm	closed	9.00am -5.00pm	Lynn Walmsley

In addition there are two further deposit points in Longridge Civic Hall and Stations Buildings. I have agreed with Peter Smithson (who takes the bookings) that we can drop off both at the Station buildings. There is normally someone there in the office from about 10am to 4pm on Thursday to receive the docs.

R:LOCAL PLAN PART 212, Rog 18 Issues and Options Consultation/Consultation Administrary opening hours August 2016.docx

Compliments slip included with document packs to libraries



RIBBLE VALLEY BOROUGH COUNCIL

With Compliments

Dear Sir or Madam,

Enclosed is a list of planning consultation documents to be made available for inspection by the general public for a six week period from Friday 26th August until 5pm on 7th October. Please ensure that the documents are available during this consultation period.

Please find enclosed the following documents:

- A covering letter providing details of the consultation;
- A folder containing the draft Proposals Map;
- · The Issues & Options consultation report;
- · The Sustainability Appraisal Scoping report; and
- Three copies of the 'call for sites' submission form (further copies can be downloaded from the RVBC website if required)

If you require any further information please contact the forward planning team on 01200 425111 or email issuesandoptions2016@ribblevalley.gov.uk

Many thanks for your assistance,

Regards,

RVBC Forward Planning team.

Council Offices Church Walk, Clitheros Lancashire BB7 2RA

Tel: 01200 425111 Fax: 01200 414488 DX Clitheroe 15157

Chief Executive: Marshall Scott CPFA Directors John Heap B. Brg. C. Eng. NICE Jano Pearson CPFA

Email to statutory consultee informing of SA Scoping Report

Diane Neville

Prom: David Hourd < David.Hourd@arcadls.com>

Sent: 26 August 2016 13:33

To: consultations@naturalengland.org.uk

Cc: Diane Neville

Subject: PW: Ribble Valley Borough Council SA Scoping Consultation

Attachments: 0141-UA003663-EEA-01-F SA Scoping Letter NE.pdf; FINAL SUSTAINABILITY

APPRAISAL SCOPING REPORT pdf

Dear Sir/Madam

Ribble Valley Borough Council is currently preparing a Housing and Economic Development DPD which will look to allocate land for housing and for economic development purposes. The first stage in this process (Regulation 18 - Issues and Options) is now available for consultation and you will be contacted separately about this.

A Sustainability Appraisal (SA) and Habitats Regulations Assessment (HRA) is being prepared alongside the OPD which builds upon the previous work undertaken for the Core Strategy. The first stage in the SA Process is Scoping and an SA Scoping Report has been produced.

We are writing on behalf of the Council to invite you to formally take part in the consultation on the scope and level of detail of the SA by repuesting your comment on the attached Scoping Report. Given the statutory five week consultation period for this we look forward to receiving your responses by 30th September.

Contact details and a response address are provided in the attached letter.

Kind regards David

David L Hourd | Technical Director – Environmental Planning | david.hourd@arcadis.com Arcadis Consulting (UK) Ltd | 5th Floor, 401 Feredey Street, Birchwood Park, Werrington | WA3 6GA | UK T. 01926 800793 | M. + 44 (0)7872 675 507



Be green, leave it on the screen.

Formerly Hyder Consulting (UK) Ltd.

Arcadis Consulting JUK) Limited is a private limited company registered in England & Wales Inglistered number (1211)9591. Registered Office at Manning House, 22 Carliste Place, London, SWIP 31A, UK. Part of the Arcadis Group of Companies along with other entities in the UK.

This e-mail and any files transmitted with it are the property of Arcadis. All rights, including without limitation copyright, are reserved. This e-mail contains information which may be configurated and may also be privileged. It is for the expessive use of the intended recipient(s), if you are not the intended recipient(s) please note that may form of distribution, copyring or use of this communication in it is strictly prohibited and may be unlawful. If you have received this communication in enter please return it to the sent of their distributions and distribution in the sent please return it to the sent and their distributions there are no expense of the Whitel reasonable procedures the e-mail and distributions is visually first on the enterprise of the not been taken to changed. Any opinions or other information in this e-mail that do not retain to the officeal business of Arcadis are neither given nor endorsed by it.

Email to statutory consultee informing of SA Scoping Report

Diane Neville

From: David Hourd < David.Hourd@arcadis.com>

Sent: 26 August 2016 13:31

To: northwest@HistoricEngland.org.uk

Cc. Diane Neville

Subject: Ribble Valley Borough Council SA Scoping Consultation

Attachments: 0141-UA003663-EEA-01-F SA Scoping Letter NE.pdf; FINAL SUSTAINABILITY

APPRAISAL SCOPING REPORT.pdf

Dear Sir/Madam

Ribble Valley Borough Council is currently preparing a Housing and Economic Development DPD which will look to allocate land for housing and for economic development purposes. The first stage in this process (Regulation 18 - Issues and Options) is now available for consultation and you will be contacted separately about this.

A Sustainability Approisal (SA) and Habitats Regulations Assessment (HRA) is being prepared alongside the DPD which builds upon the previous work undertaken for the Core Strategy. The first stage in the SA Process is Scoping and an SA Scoping Report has been produced.

We are writing on behalf of the Council to <u>Invite you to formally take part in the consultation on the scope and level of detail of the SA by requesting your comment on the attached Scoping Report. Given the statutory five week consultation period for this we look forward to receiving your responses by 30th September.</u>

Contact details and a response address are provided in the attached letter.

Kind regards David

David L Hourd | Technical Director – Environmental Planning | <u>david hourd@arcadis.com</u>

Arcadis Consulting (UK) Ltd | 5th Floor, 401 Faraday Street, Birchwood Park, Warrington | WA3 6GA | UK T. 01925 200753 | M. + 44 (0)7672 675 607

www.arcadis.com



Bu green, leave it on the screen.

Formerly Hyder Consulting (UK) Ltd.

Arcacle Consulting (UK) Umited is a physic Similed company registered in England B. Wales (registered number 02212959). Registered Cifica at Manning House, 22 Carlaic Place, London, SWIP IIA, UY. Part of the Arcade Group of Companies along with other entitles in the UK.

This e-mail and say files transmitted with it are the property of Arcadis, Atindphs, including without limitation copyright are reserved. This e-mail contains information which may be confidential and may also be privileged. It is for this exclusive use of the intended recipions(s), if you are not the intended recipions(s) please note that pay form of distribution, copying or use of this communication or the information in it is strictly prohibited and may be unlawful. If you have received this communication in some please return it to the sender addition the e-mail and destroy any copies of it. White it researable procedures have been taken to ensure no software viouses are present in our emails we cannot guarantee that this e-mail or any attachment is vious-like or has not been intercepted or changed. Any opinions or other information in this e-mail that do not relate to the official business of Arcadis are neither given nor ordorsed by it.

1

Email to statutory consultee informing of SA Scoping Report

Diane Neville

From: David Hourd < David.Hourd@arcadis.com>

Sent: 26 August 2016 13:34

To: enquirles@environment-agency.gov.uk

Cc: Diane Neville

Subject: Ribble Valley Borough Council SA Scoping Consultation

Attachments: FINAL SUSTAINABILITY APPRAISAL SCOPING REPORT pdf; 0142-UA003663-EEA-01-

F SA Scoping Letter EA.pdf

Dear Sir/Madam

Ribble Valley Borough Council is currently preparing a Housing and Economic Development DPD which will look to allocate land for housing and for economic development purposes. The first stage in this process (Regulation 18 - Issues and Options) is now available for consultation and you will be contacted separately about this.

A Sustainability Appraisal (5A) and Habitats Regulations Assessment (HRA) is being prepared alongside the OPD which builds upon the previous work undertaken for the Core Strategy. The first stage in the SA Process is Scoping and an SA Scoping Report has been produced.

We are writing on behalf of the Council to Invite you to formally take part in the consultation on the scope and level of detail of the SA by requesting your comment on the attached Scoping Report. Given the statutory five week consultation period for this we look forward to receiving your responses by 30th September.

Contact details and a response address are provided in the attached letter.

Kind regards

David

David L Hourd | Technical Director – Environmental Planning | <u>david.hourd@arcadis.com</u>

Arcadis Consulting (UK) Ltd | 5th Floor, 401 Faraday Street, Birchwood Park, Warrington | WA3 6GA | UK T, 01925 800753 | M. • 44 (0)7872 675 607



Be green, leave it on the screen.

Formerly Hyder Consulting (UK) Ltd.

Arcadis Consulting (UK) Umited is a private limited company registered in England & Wales (registered number 02212989). Registered Office of Manning House, 22 Carriste Place, London, SWOP 11A, UK. Port of the Arcadis Group of Companies along with other entities in the UK.

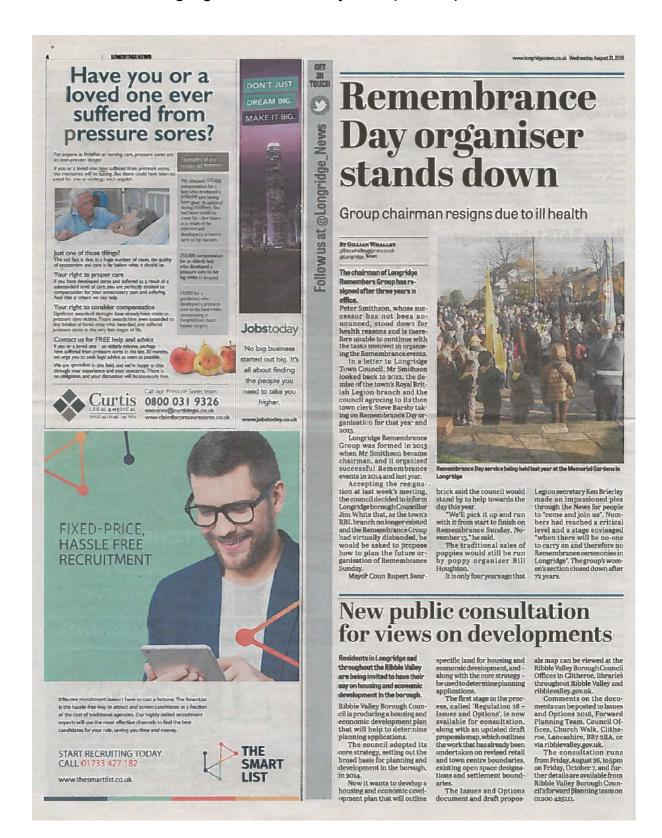
This e-mail and any files transmitted with it are the property of Arcadis. All rights, including without finitishon copyright, are reserved. This e-mail contains information which may be considerable are may see be printeged. It well the exclusive use of the intended recipient(s), place not of the intended recipient(s) places note that place are not the communication or the information in it is strictly prohibited and may be unlawful. If you have received this communication in he server and then delete the o-mail and destroy any copies of it. Whitst reasonable procedures have been taxen to ensure no software vincess are present in our smalls we cannot guarantee that this e-mail or any etachment is well-free or has not been herecepted or changed. Any opinions or other information in this e-mail that do not relate to the official business of Arcadis are neither given not endorsed by it.

3

Press release in Clitheroe Advertiser (01/09/16)



Press release in Longridge and Ribble Valley News (01/09/16)



Poster sent out to all Parish Council Clerks for display in their Pasrsh area/ on their public notice baords



Consultation on the Housing and Economic Development DPD and Draft Proposals Map

A part of the Local Plan for Ribble Valley



Our consultation runs from Friday 26 August to 5pm on Friday 7 October 2016.

Go to www.ribblevalley.gov.uk to see the document or ask to view it in the council offices in Clitheroe or your local library or Tel: 01200 425111 for more information

Pages from the RVBC website relating to the consultation

Have Your Say on Housing and Economic Development | Ribble Valley Borough Cou... Page 1 of 1

Home / Latest news / Have Your Say on Housing and Economic Development

Have Your Say on Housing and Economic Development

Published Friday, 26 August 2016

Residents in Ribble Valley are being invited to have their say on housing and economic development in the borough.

Ribble Valley Borough Council is producing a housing and economic development plan that will help to determine planning applications.

The council adopted its core strategy setting out the broad basis for planning and development in the borough in 2014.

Now it wants to develop a housing and economic development plan that will outline specific land for housing and economic development, and – along with the core strategy – be used to determine planning applications.

The first stage in the process, called 'Regulation 18 – Issues and Options', is now available for consultation, along with an updated draft proposals map, which puttings the work that has already been undertaken on revised retail and town centre boundaries, existing open space designations and settlement boundaries.

The Issues and Options document and draft proposals map are available at Housing and Economic DPD Ribble Valley Borough Council Offices in Oltheroe, and libraries throughout Ribble Valley.

Comments on the documents can be emailed to Issuesandoptions2016@ribblevalley.gov.uk or posted to Issues and Options 2016, Forward Planning Team, Council Offices, Church Walk, Clitheroe, Lancashire, BB7 2RA.

The consultation runs from Friday 26 August, to Spm on Friday 7 October, and further details are available from Ribble Valley Borough Council's forward planning team on 01200 425111.

More articles in the news archive

https://www.ribblevalley.gov.uk/news/article/785/have_your_say_on_housing_and_e... 26/08/2016

 $https://www.ribblevalley.gov.uk/downloads/file/10726/sustainability_appraisal_sa_sc...-26/08/2016$

Housing and Economic Development DPD: Issues and Options Consultation (Regulati... Page 1 of 3

<u>Home</u> / <u>Planning and Buildings</u> / <u>Planning Policies</u> / Housing and Economic Development OPD (HED DPD)

Housing and Economic Development DPD (HED DPD)

Housing and Economic Development DPD: Issues and Options Consultation (Regulation 18) and Draft Proposals Map

The Council is carrying out consultation on the above from Fridey 26 August 2016 to Spm Friday 7 October 2016.

The following documents are available for comment and consultation at this stage.

Issues and Options Consultation report

The Issues and Options Consultation Report sets out background information and matters the HED DPD needs to address. It also includes options for sites which might be considered for allocation to meet any outstanding housing and employment requirements. These are shown within the document but not on this draft Proposals Map as no decisions have yet been taken on which sites will be allocated.

Draft Proposals Map

The draft Proposals Map shows the extent of proposed designations including: Draft Town Centro Boundaries for Clitheroe, Longridge and Whalley; draft settlement boundaries, existing housing and employment commitments; existing employment areas; a variety of existing designations (e.g. ADNB, Open Countryside, Green Belt, historic and environmental assets etc.); and constraints (e.g. flood risk areas, Mineral Safoguarding Areas etc.)

Sustainability Appraisal Scoping report

Sustainability Appraisal Scoping report

The Council is seeking views and feedback on:

- Matters set out in the Regulation 18 Issues and Options Consultation report
- The draft Proposals Map
- The Sustainability Appraisal Scoping report
- Whesher the HED DPD covers all such matters as it ought to.

https://www.ribblevalley.gov.uk/info/200364/plunning_policies/1674/housing_and_ec... 26/08/2016

Housing and Economic Development DPD: Issues and Options Consultation (Regulation, Page 2 of 3

Call for Sites

As part of this consultation the Council is carrylag out a limited "Call for Sites" exercise which gives the opportunity to suggest alternate sites for meeting outstanding development requirements in the locations specified in the Issues and Opinions consultation document. You can suggest these for consideration as part of the plan making process by completing and submitting a Call for Sites form.

Background and Evidence

Background and evidence papers referred to in the Issues and Opinions report are also available to view, but are not themselves being consulted on.

The consultation documents are available to view at the Level Ø Reception, Council Offices, Church Walk, Clitheroe, during normal office hours.

They will also be available at the following libraries during their normal opening hours:

- Chatburn Library, Sawley Road, Chatburn
- Clitheroe Library, Church Street, Clitheroe
- Longridge Library, Berry Lane, Longridge
- Mellor Library, St Mary's Gardens, Mellor
- · Read Library, Jubilee Street, Read
- · Whalley Library, Abbey Road, Whalley.

In addition the documents will be available to view at the following locations during their normal opening hours:

- Longridge Civic Hall; and
- The Station Buildings, Longridge

Copies of documents can be made available at a charge.

Comments on the documents can be emelled to Issuesandoptions2016@ribblevalley.gov.uk or sent by post bo:

Tasues and Options 2016 consultation Forward Planning Council Offices Church Walk Clitheroe BB7 ZRA

https://www.ribblevalley.gov.uk/info/200364/planning_policies/1674/housing_and_ee... 26/08/2016

Housing and Economic Development DPD: Issues and Options Consultation (Regulati... Page 3 of 3 The closing data for comments is 5pm Friday 7 October 2016 Pages in Housing and Economic Development DPD (HED DPD) 1. Housing and Economic Development DPD (HED DPD) 2. You are here: Housing and Economic Development DPD: issues and Options Consultation (Regulation 18) and Draft Proposals Map 3. Background and evidence papers https://www.ribblevalley.gov.uk/info/200364/planning_policies/1674/housing_and_ec... 26/08/2016 Housing and Economic Development DPD Proposals Map | Ribble Valley Borough C., Page 1 of 2

<u>Home / Document downloads</u> / <u>Planning and Buildings</u> / <u>Planning Policy</u> / Housing and Economic Development DPD Proposals Map

Housing and Economic Development DPD Proposals Map

The draft proposals map shows the extent of proposed designations.

Sheet 1 - Proposals Map

File type: PDF Size: 7.45 MB

Sheet 2 - Bolton by Bowland (1), Holden (2), Tosside(3), Slaidburn (4), Newton (5), Dunsop Bridge (6), Chipping (7)

File type: PDF Size: 4.43 MB

Sheet 3 - A59 Corridor Map, Copster Green (13), Hurst Green (16), Mellor (11), Ribchester (12)

File type: PDF Size: 18.89 MB


Sheet 4 - Clitheroe (22), Clitheroe Town Centre (23), Gisburn (32), Longirdge (8), West Bradford (25), Worston (27)

File type: PDF Size: 10.9 MB

Sheet 5 - Brockhall Village (17), Chatburn (28), Downham (29), Langho (15), Mellor Brook (9), Osbaldeston (10), Pendleton (21), Read/Simonstone (19), Sawley (30), Waddington (24), Wilpshire (14)

File type: PDF Size: 9,59 MB

https://www.ribblevalley.gov.uk/downloads/download/7494/housing_and_economic_... 26/08/2016



<u>Home</u> / <u>Planning and Buildings</u> / <u>Planning Policy</u> / Housing and Economic Development DPD (HED DPD)

Housing and Economic Development DPD (HED DPD)

Following the adoption of the Core Strategy in December 2014 the Council propose to prepare a Housing and Economic Development Development Plan Document (HED DPD). This plan will set out more detailed policy coverage for matters relating to housing and economy to fully implement the policies of the Core Strategy. The HED DPD will be accompanied by a Proposals Map which will show on an Ordnance Survey base the extent of allocations and designations arising from the adopted Core Strategy and the HED DPD. When adopted the HED DPD and Proposals Map will form part of the statutory development plan for the borough.

The preparation of the HED DPD will be in accordance with statutory and regulatory requirements. For the losest anticipated timescale, please refer to the up to date Local Development Scheme. The main stages of plan preparation are as follows:

Issues and Options (Regulation 18)

The Council is undertaking consultation on this stage of plan preparation from **Friday 26 August 2016** to **Friday 7 October 2016**. A draft Proposals Map and Sustainability Appraisal Scoping Report are also available as part of the consultation. The closing date for comments is **Spin Friday 7 October 2016**. For more details see Housing and Economic Development DPD: Issues and Opinions Consultation (Regulation 18) and Draft Proposals Map.

Following the Regulation 18 Consultation a 'Summary of Representations' document will be available to

Publication of Preferred Option (Regulation 19)

Future stage not yet underlaken

Submission to Secretary of State (Regulation 22)

Future stage not yet undertaken

Examination in Public (Regulation 24)

Future stage not yet undertaken

Adoption (Regulation 26)

Future stage not yet undertaken

These pages will be updated as the plan progresses.

https://www.ribblevalley.gov.uk/info/200364/planning_policies/1674/housing_and_ec... 26/08/2016

Housing and Economic Development DPD (HED DPD) | Housing and Economic Dev... Page 2 of 2 $\,$ Pages in Housing and Economic Development DPD (HED DPD) 1. You are here: Housing and Economic Development DPD (HED DPD) 2. Housing and Economic Development DPD: Issues and Options Consultation (Regulation 18) and Draft Proposals Map 3. Background and evidence papers https://www.ribblevailey.gov.uk/info/200364/planning_policies/1674/housing_and_ec... 26/08/2016 Home / Planning and Buildines / Planning Policy

Planning Policy



Adopted Core Strategy



Housing and Economic DPD



Local Development Framework

Categories in Planning Policy

Core Strategy

The Core Strategy was adopted on 14 December 2014.

Neighbourhood Planning

Information on how to prepare a Neighbourhood Plan

Planning Policy Consultation

Current and past Planning Policy Consultations.

Contact Planning Policy

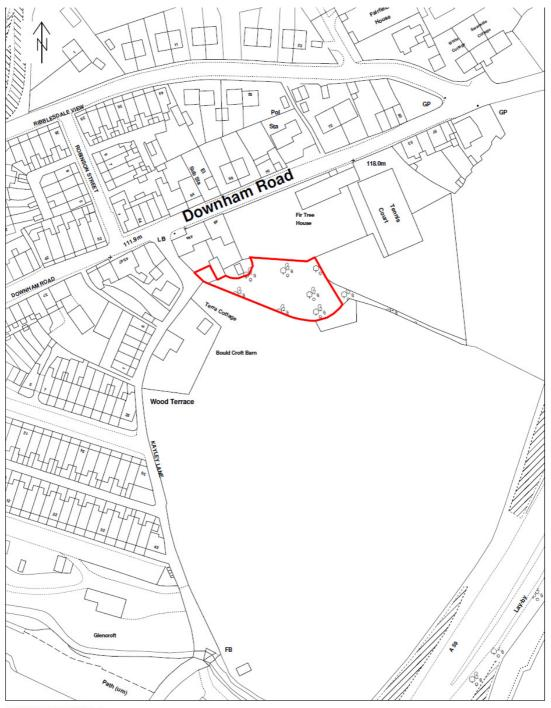
Contact details for the Planning Policy team.

https://www.ribblevalley.gov.uk/info/200364/planning_policy

26/08/2016

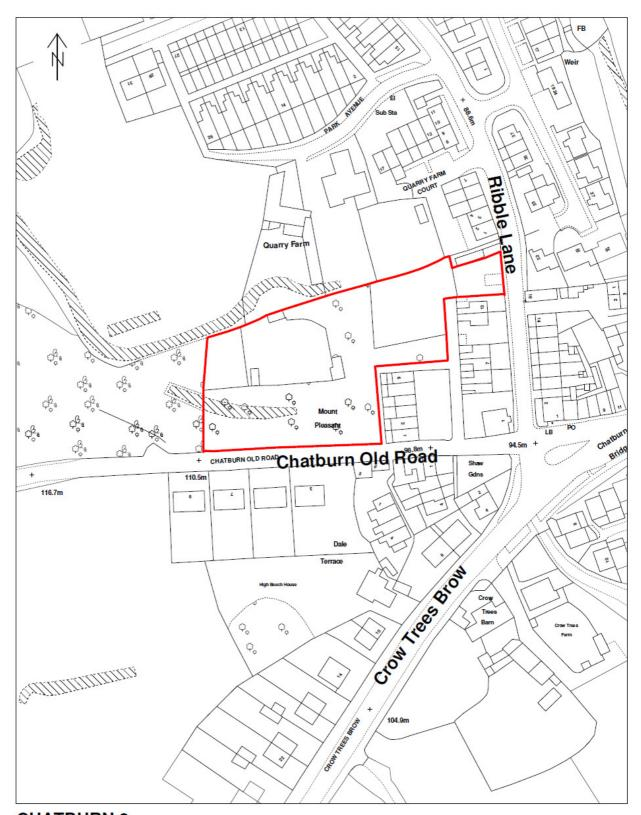
APPENDIX TWO: OPTIONS FOR POTENTIAL HOUSING ALLOCATION (MAPS)

As presented in the Regulation 18 HED DPD



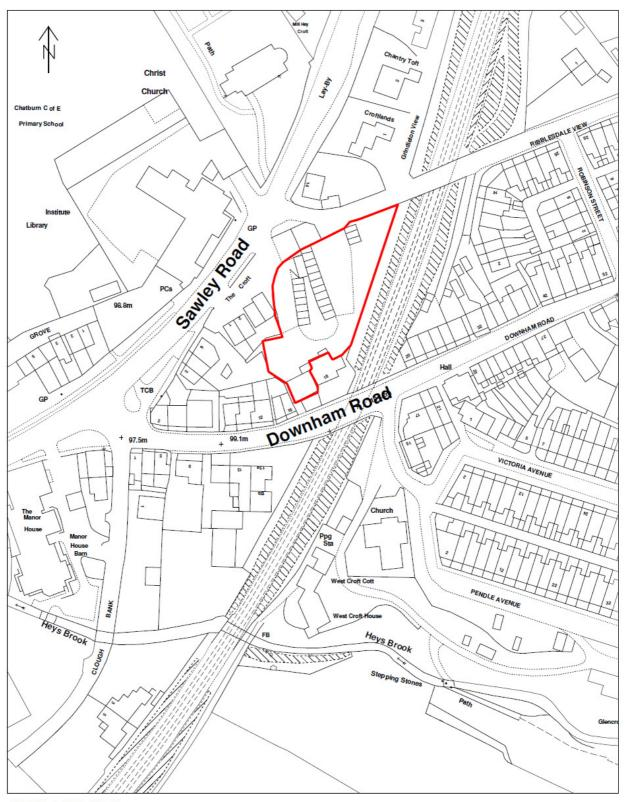
CHATBURN 1

This map is reproduced from Ordnance Survey material with the permission of Ordnance Survey on behalf of the Controller of Her Majesty's Stationery Office © Crown copyright. Unauthorised reproduction infringes Crown copyright and may lead to prosecution or civil proceedings.



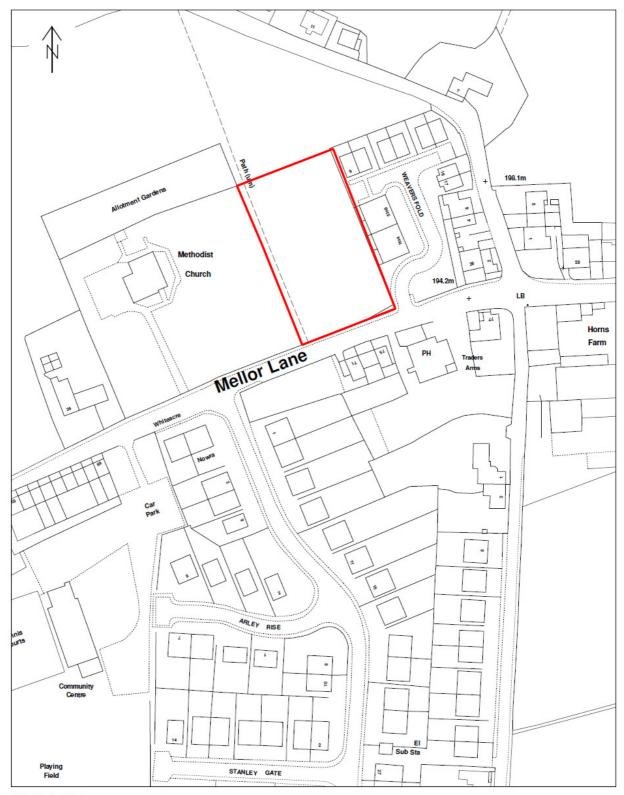
CHATBURN 2

This map is reproduced from Ordnance Survey material with the permission of Ordnance Survey on behalf of the Controller of Her Majesty's Stationery Office © Crown copyright. Unauthorised reproduction infringes Crown copyright and may lead to prosecution or civil proceedings.



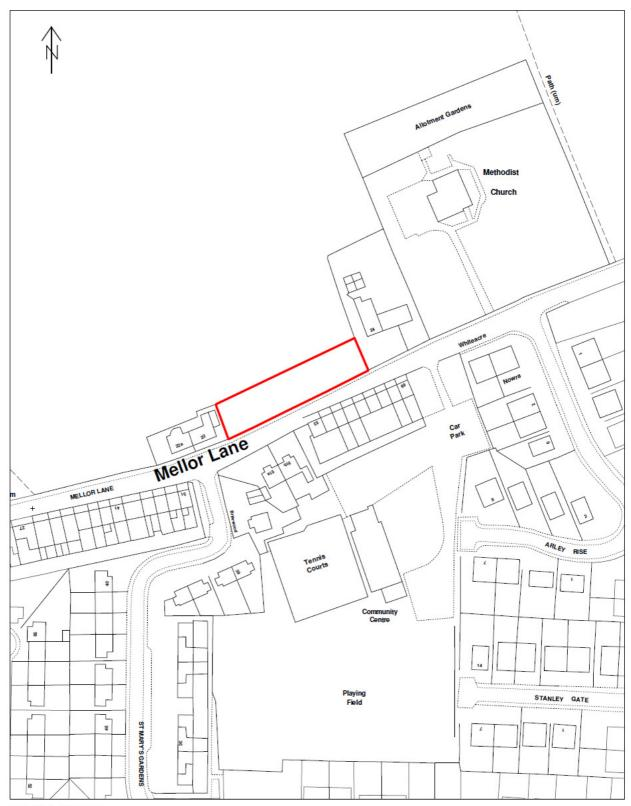
CHATBURN 3

This map is reproduced from Ordnance Survey material with the permission of Ordnance Survey on behalf of the Controller of Her Majesty's Stationery Office © Crown copyright. Unauthorised reproduction infringes Crown copyright and may lead to prosecution or civil proceedings.



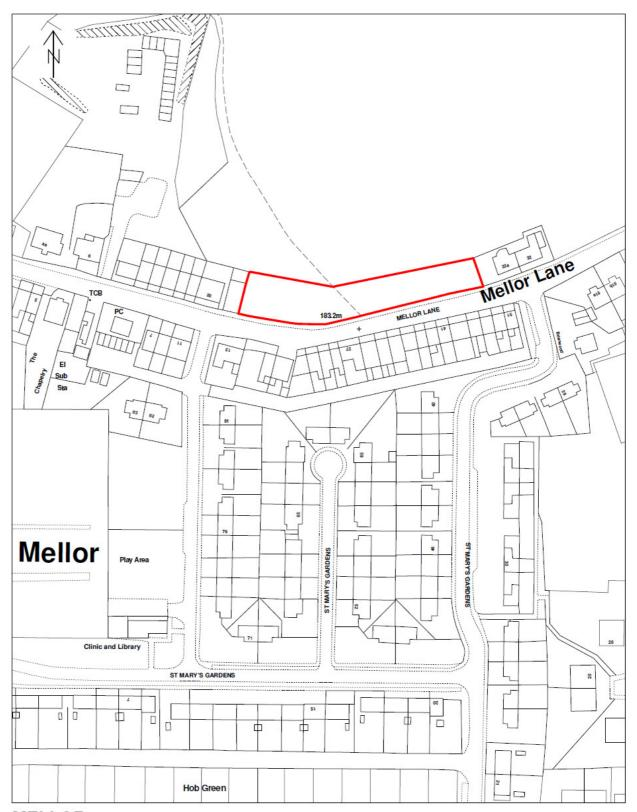
MELLOR 1

This map is reproduced from Ordnance Survey material with the permission of Ordnance Survey on behalf of the Controller of Her Majesty's Stationery Office © Crown copyright. Unauthorised reproduction infringes Crown copyright and may lead to prosecution or civil proceedings.



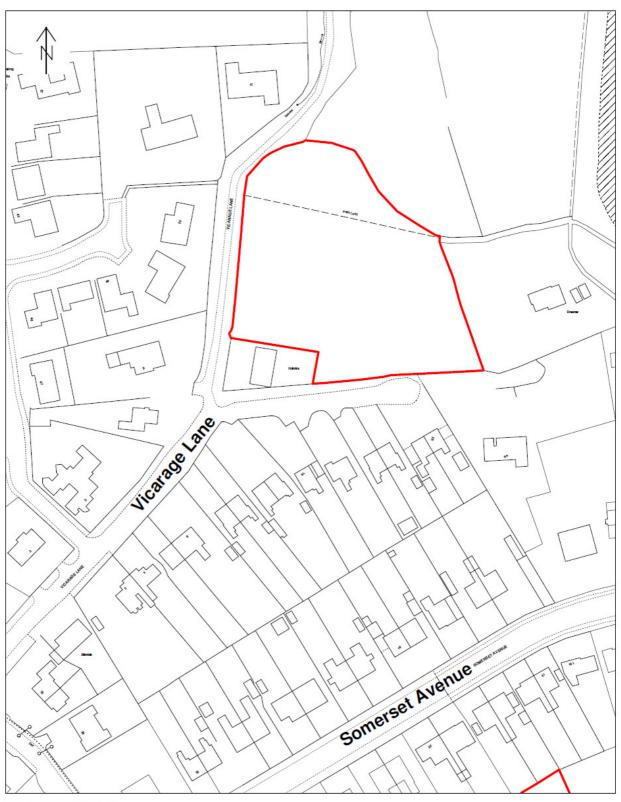
MELLOR 2

This map is reproduced from Ordnance Survey material with the permission of Ordnance Survey on behalf of the Controller of Her Majesty's Stationery Office © Crown copyright. Unauthorised reproduction infringes Crown copyright and may lead to prosecution or civil proceedings.



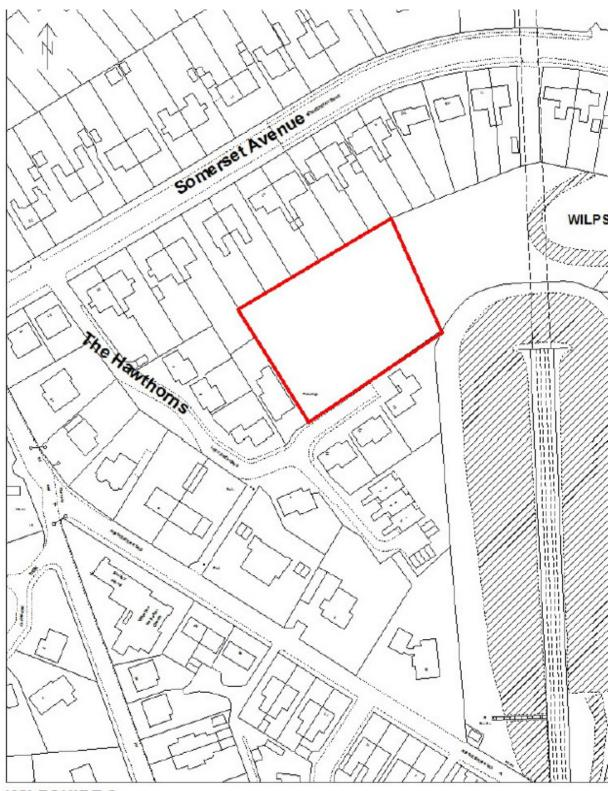
MELLOR 3

This map is reproduced from Ordnance Survey material with the permission of Ordnance Survey on behalf of the Controller of Her Majesty's Stationery Office © Crown copyright. Unauthorised reproduction infringes Crown copyright and may lead to prosecution or civil proceedings.



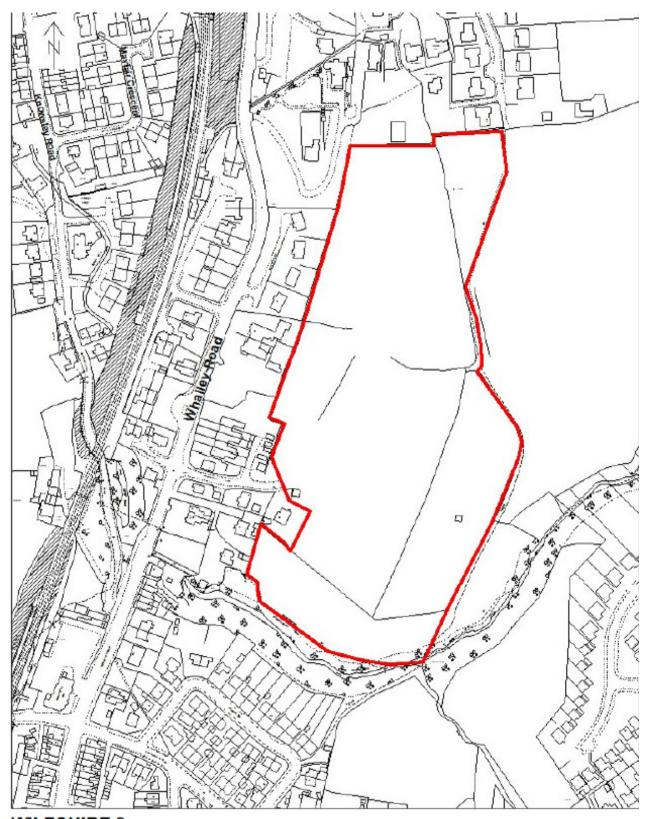
WILPSHIRE 1

This map is reproduced from Ordnance Survey material with the permission of Ordnance Survey on behalf of the Controller of Her Majesty's Stationery Office © Crown copyright. Unauthorised reproduction infringes Crown copyright and may lead to prosecution or civil proceedings.



WILPSHIRE 2

This map is reproduced from Ordnance Survey material with the permission of Ordnance Survey on behalf of the Controller of Her Majesty's Stationery Office © Crown copyright. Unauthorised reproduction in tringes Crown copyright and may lead to prosecution or divil proceedings.



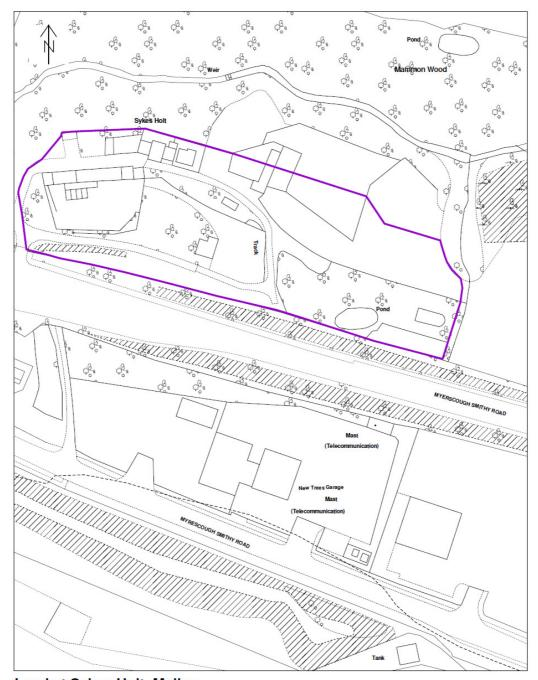
WILPSHIRE 3

This map is reproduced from Ordnance Survey material with the permission of Ordnance Survey on behalf of the Controller of Her Majesty's Stationery Office © Crown copyright. Unauthorised reproduction in tinges Crown copyright and may lead to prosecution or civil proceedings.

APPENDIX THREE: OPTIONS FOR POTENTIAL ECONOMY AND EMPLOYMENT LAND ALLOCATION (MAPS)

As presented in the Regulation 18 HED DPD

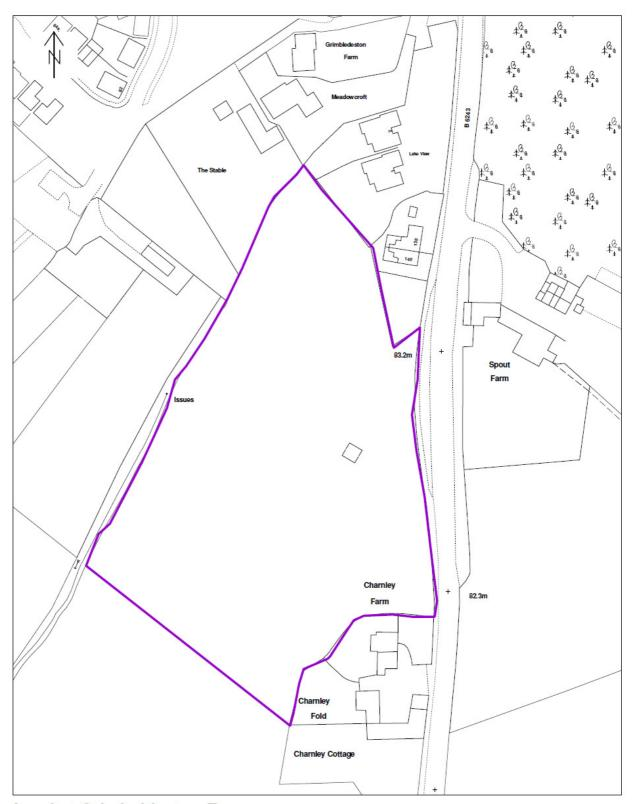
Proposed Employment Allocation Options Site 1- Land at Sykes Holt, Mellor



Land at Sykes Holt, Mellor

This map is reproduced from Ordnance Survey material with the permission of Ordnance Survey on behalf of the Controller of Her Majesty's Stationery Office © Crown copyright. Unauthorised reproduction infringes Crown copyright and may lead to prosecution or civil proceedings.

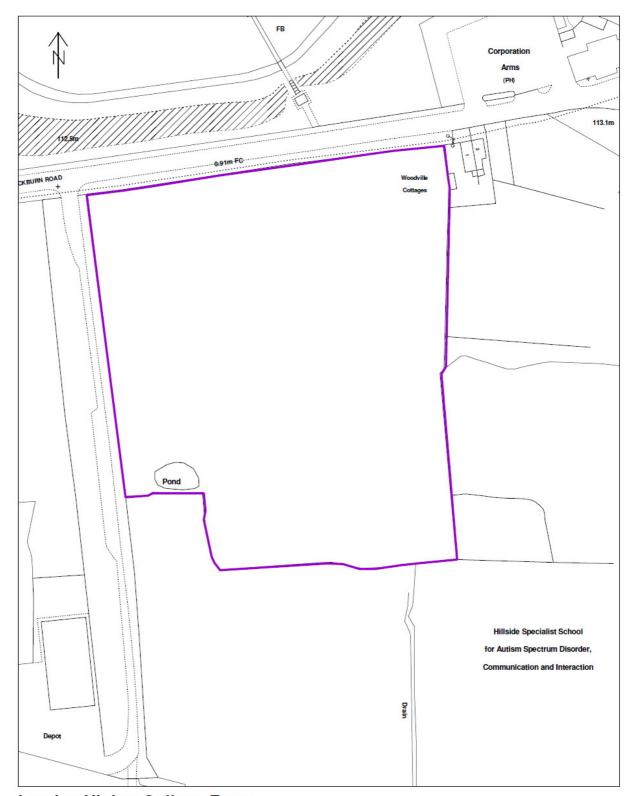
Proposed Employment Allocation Options Site 2- Land at Grimbaldeston Farm, Longridge



Land at Grimbaldeston Farm

This map is reproduced from Ordnance Survey material with the permission of Ordnance Survey on behalf of the Controller of Her Majesty's Stationery Office © Crown copyright. Unauthorised reproduction infringes Crown copyright and may lead to prosecution or civil proceedings.

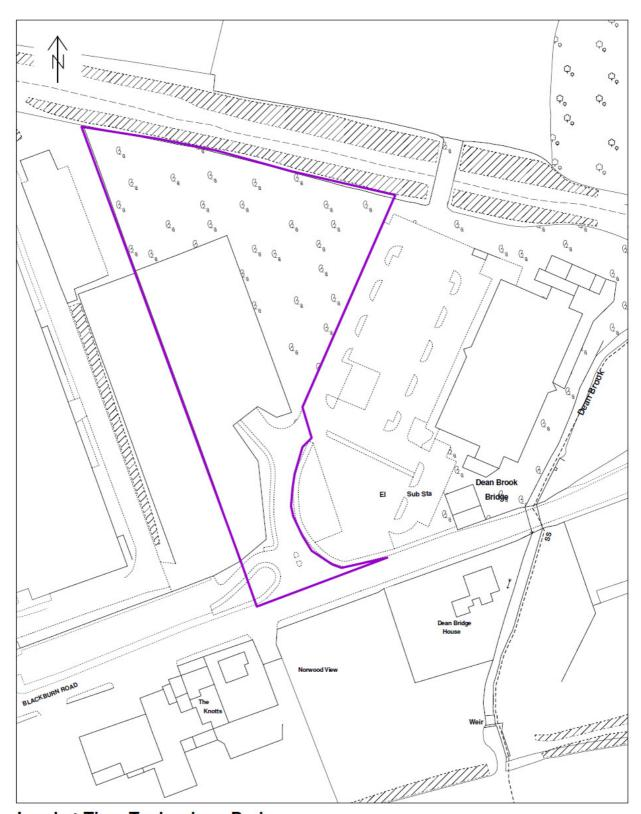
Proposed Employment Allocation Options Site 3- Land at Higher College Farm, Longridge



Land at Higher College Farm

This map is reproduced from Ordnance Survey material with the permission of Ordnance Survey on behalf of the Controller of Her Majesty's Stationery Office © Crown copyright. Unauthorised reproduction infringes Crown copyright and may lead to prosecution or civil proceedings.

Proposed Employment Allocation Options Site 4- Land at Time Technology Park, Simonstone



Land at Time Technology Park

This map is reproduced from Ordnance Survey material with the permission of Ordnance Survey on behalf of the Controller of Her Majesty's Stationery Office © Crown copyright. Unauthorised reproduction infringes Crown copyright and may lead to prosecution or civil proceedings.