UPDATE POSITION FOR INSPECTOR ON THE

HOUSING & ECONOMIC DEVELOPMENT DPD ALLOCATIONS



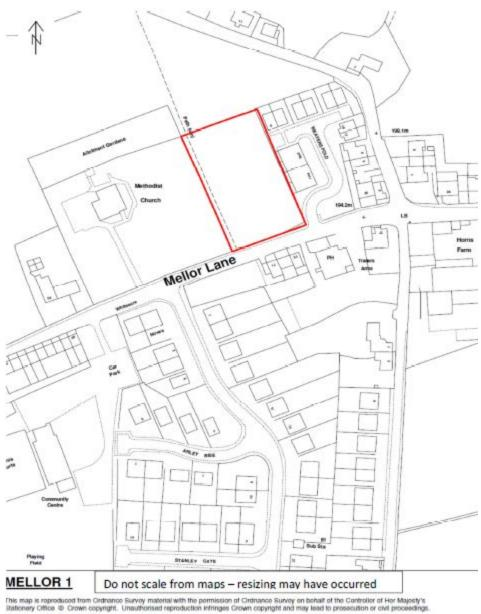
1st December 2017

Forward Planning Section

In terms of the 2 Housing allocations and 3 employment land allocations set out in the HED DPD, this document provides updates on these in terms of whether any new applications have been submitted or decided since the submission of the HED DPD in July 2017.

Policy HAL1: Land at Mellor Lane

The following site is proposed for residential allocation within the settlement of Mellor.

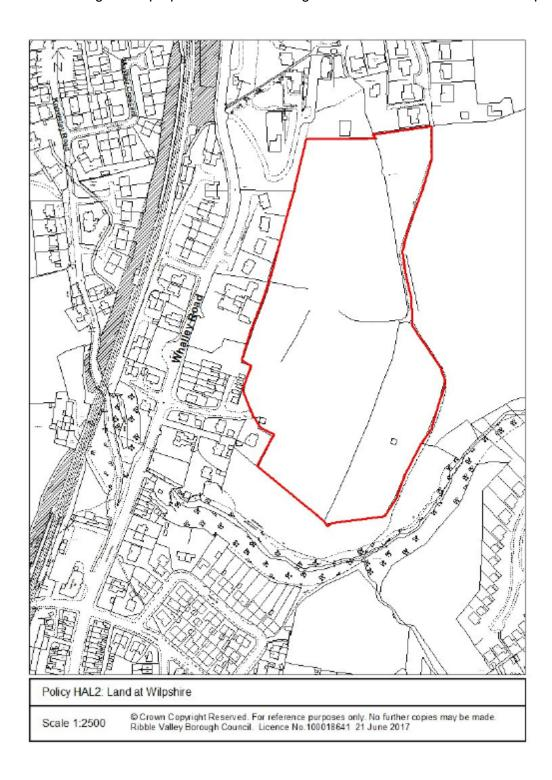


Ribble Valley Borough Council. Licence No. LA 100018641 25 May 2016 1:1250

Update position November 2017: No updates to report. No new applications submitted or outstanding.

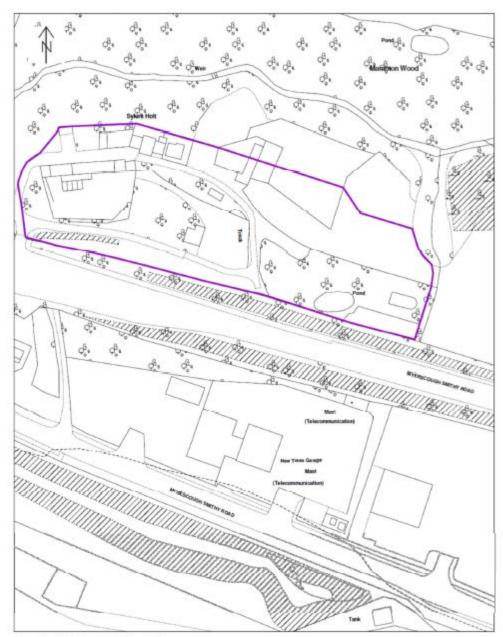
Policy HAL2: Land at Wilpshire

The following site is proposed as the housing allocation for the settlement of Wilpshire.



<u>Update position November 2017:</u> No updates to report. No new applications submitted or outstanding.

Policy EAL1: Land at Sykes Holt, Mellor



Land at Sykes Holt, Mellor

This map is reproduced from Ordnance Survey material with the permission of Ordnance Survey on behalf of the Controller of Her Majesty's Stationery Office © Crown copyright. Unauthorised reproduction infringes Crown copyright and may lead to prosecution or civil proceedings

Ribble Valley Borough Council. Licence No. LA 100018641 12 August 2016 1:1250

Do not scale from maps - resizing may have occurred

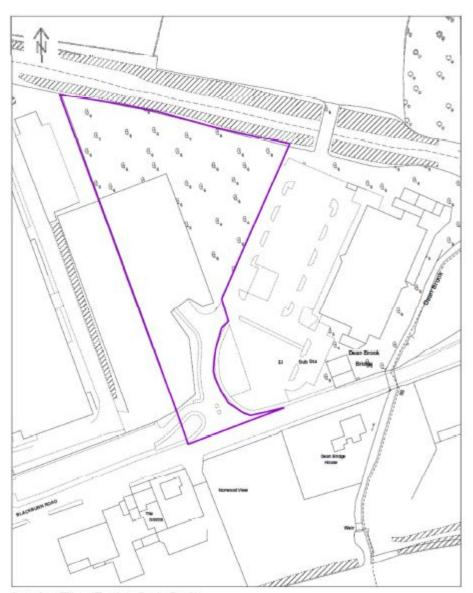
<u>Update position November 2017:</u> Application 3/2016/0962 Conversion of listed building to heritage Centre and development of new office building, craft brewery, garage and stabling with associated car park and operational development. APPROVED WITH CONDITIONS Date: 24/10/2017 https://www.ribblevalley.gov.uk/planningApplication/27799

Application 3/2017/0142 Discharge of conditions 3 (car park details), 4 (new access), 5 (lighting details) and 8 (landscaping) from listed building consent 3/2016/0963. APPROVED WITH CONDITIONS Date: 25/09/2017

https://www.ribblevalley.gov.uk/planningApplication/28165

Application 3/2017/0122 Discharge of conditions 4 (car park details), 5 (construction method statement), 8 (visibility splays), 13 (new access), 16, 17, 19, 20 (Flood Risk Assessment and design and maintenance of sustainable drainage), 12 (lighting details), 24 (tree protection details), 25 (landscaping), 26 (bat and bird boxes), 27 (noise details) from planning permission 3/2016/0962 APPROVED WITH CONDITIONS Date: 24/10/2017 https://www.ribblevalley.gov.uk/planningApplication/28146

Policy EAL2: Land at TIME Technology Park, Simonstone



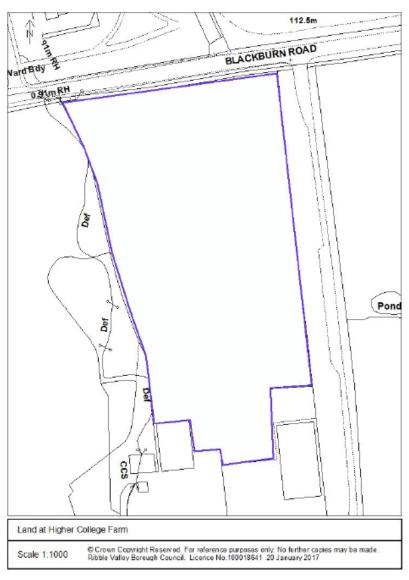
Land at Time Technology Park

Do not scale from maps - resizing may have occurred

<u>Update position November 2017:</u> Application 3/2017/0284 Proposed Business Park comprising 18 industrial units for B8 (storage and distribution) and B1 (offices and light industry) uses (resubmission of application 3/2015/0906). Application registered 06/04/17: Planning and Development Committee decision (28/09/17) deferred and delegated to Director of Community Servicers subject to work delegated to the Director of Community Services being Satisfactorily Completed (Awaiting signed s106 agreement)

https://www.ribblevalley.gov.uk/planningApplication/28302

Policy EAL3: Land at Higher College Farm, Longridge



Do not scale from maps - resizing may have occurred

<u>Update position November 2017:</u> (Application 3/2017/0602 (relating to plan above) Application for Outline planning permission for industrial units (use classes B1, B2, B8) and associated access, parking, landscaping and services infrastructure with all matters reserved except access. Change of use of farmhouse to office (B1). Application approved at Planning and Development Committee on 30/11/17. https://www.ribblevalley.gov.uk/planningApplication/28613

ADJACENT SITE- NOT ALLOCATION SITE: Application 3/2017/0317 site adjacent to allocation site Approved with conditions at planning and development Committee 31/08/17 https://www.ribblevalley.gov.uk/planningApplication/28335