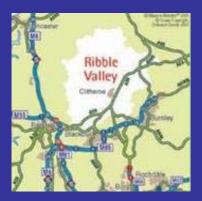
Ribble Valley Borough Council



Core Strategy 2008 – 2028 A Local Plan for Ribble Valley Regulation 19 Publication Draft Resultant changes to the Proposals Map







CORE STRATEGY 2008 – 2028

A LOCAL PLAN FOR RIBBLE VALLEY REGULATION 19 PUBLICATION DRAFT

RESULTANT CHANGES TO THE PROPOSALS MAP

BACKGROUND

This document has been prepared by Ribble Valley Borough Council to satisfy the requirements of the Town and Country Planning (Local Planning) (England) Regulations 2012. It refers in particular to Regulation 17 that requires the authority to produce as one of the proposed submission documents a submission policies map if the adoption of the Local Plan would result in changes to the adopted policies map. In Ribble Valley's case, the adopted policies map is the Proposals Map that accompanies the Ribble Valley Districtwide Local Plan that was adopted in June 1998.

For clarity, the adopted Proposals Map consists of a proposals map covering the whole of the borough and prepared at a scale of 1:50,000. This Proposals Map identifies a series of more detailed inset maps at varying scales, which provide a greater level of detail in relation to the parts of the borough that they relate to. The adopted Proposals Map can be viewed on the Council's web site.

The Core Strategy as drafted provides for strategic level policies and as part of its delivery and implementation approach, a series of development management policies. Collectively, the policies serve to update those policies of the Districtwide Local Plan that have continued to operate following earlier 'saving' procedures. Information on the saved policies and how the Core Strategy replaces, supersedes or updates them is included in Appendix 1 to this document.

GENERAL CHANGES TO THE PROPOSALS MAP

In many instances, the adoption of the Core Strategy will lead to the need to update Districtwide Local Plan policies with their equivalent Core Strategy or Development Management statement references. This will lead to changes to the keys and references on the Proposals Map and relevant Inset Sheets as a matter of course. Title panels and labelling will also need to be updated. Similarly, where the intention is that the adoption of the Core Strategy will lead to a policy not being replaced, the Proposals Map and Inset Sheets will be amended accordingly.

CHANGES WHERE POLICIES ARE NOT REPLACED

The following table, Table 1 identifies those policies that will not be replaced upon adoption of the Core Strategy and indicates the associated relevant change to the Proposals Map:

Districtwide Local Plan Policy	Proposals Map or Inset Sheet	Plan Extract
ENV5 Open land	Sheet 8, Inset 2	1
	Sheet 8, Inset 31	2
A1 Primrose Lodge	Sheet 2, Inset 6	3
A2 Brockhall Village	Proposals Map	4
A3 Calderstones	Sheet 2, Inset 34	5

Table 1 Changes where policies are not replaced

CHANGES WERE POLICIES ARE NOT PREVIOUSLY SAVED

The following table, Table 2 identifies those policies that were not saved from the Districtwide Local Plan saving procedures in either 2004 or 2007 and by virtue of that process and the subsequent requirement to update the Proposals Map upon adoption of the Core Strategy, would no longer appear on the Proposals Map:

Districtwide Local Plan Policy	Proposals Map or Inset Sheet	Plan Extract
H1 Housing	Sheet 2, Inset 5	6
H1 Housing	Sheet 6, Inset 24	7
RT13 Golf driving range	Sheet 2, Inset 4	8
RT21 Langden Intake	Sheet 1, Proposals Map	9
T4 Safeguarded land	Sheet 1, Proposals Map	4
T5 Read/Simonstone By-Pass	Sheet 1, Proposals Map	4
T5 Read/Simonstone By-Pass	Sheet 8, Inset 21	10
T9 Clitheroe Interchange	Sheet 2, Inset 5	11

Table 2 Changes were policies are not previously saved

ALLOCATION OF STANDEN STRATEGIC SITE

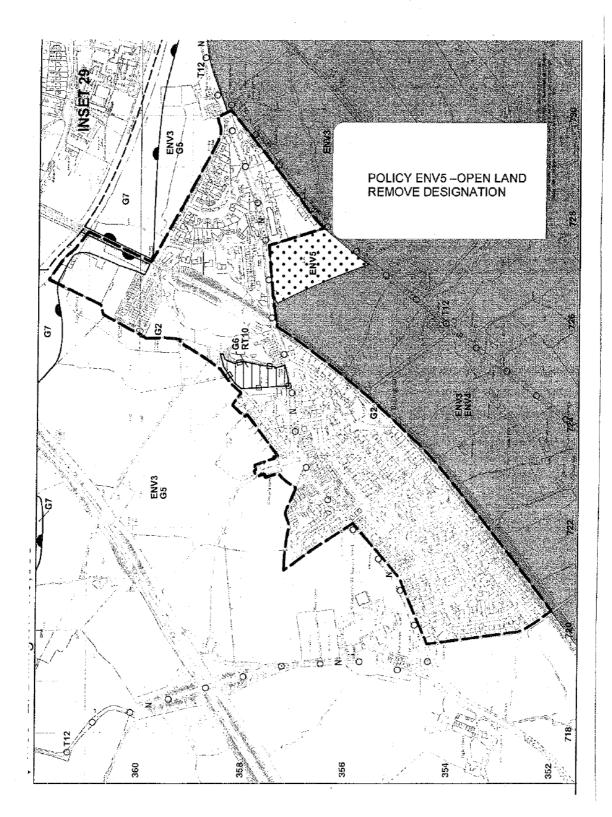
The Council will prepare a separate Development Plan Document that deals with specific land allocations for Housing and Employment land. This may also require a settlement boundary review that would be undertaken at the same time were proposed allocations led to a change. However, the Core Strategy does propose a strategic land allocation for development at Clitheroe as part of its strategy. The proposal is anticipated to include residential, employment and other local facilities. This allocation is shown on Plan Extract 12 and provides the detailed boundary, as it would appear on the Proposals Map for the strategic site. Plan extracts 13 and 14 show the change to Insets 4 and 6 respectivley.

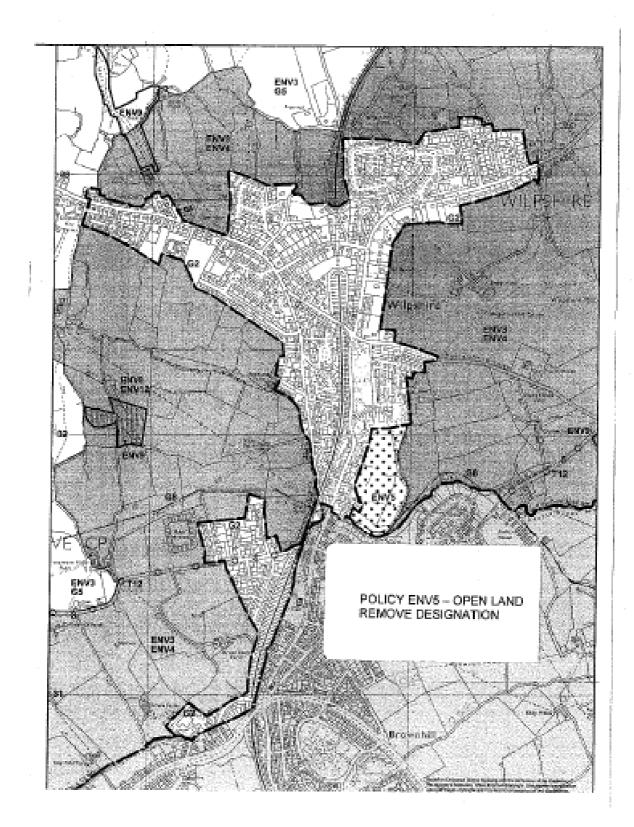
CHANGES WHERE NEW POLICY SUPERSEDES SAVED DISTRICTWIDE POLICIES

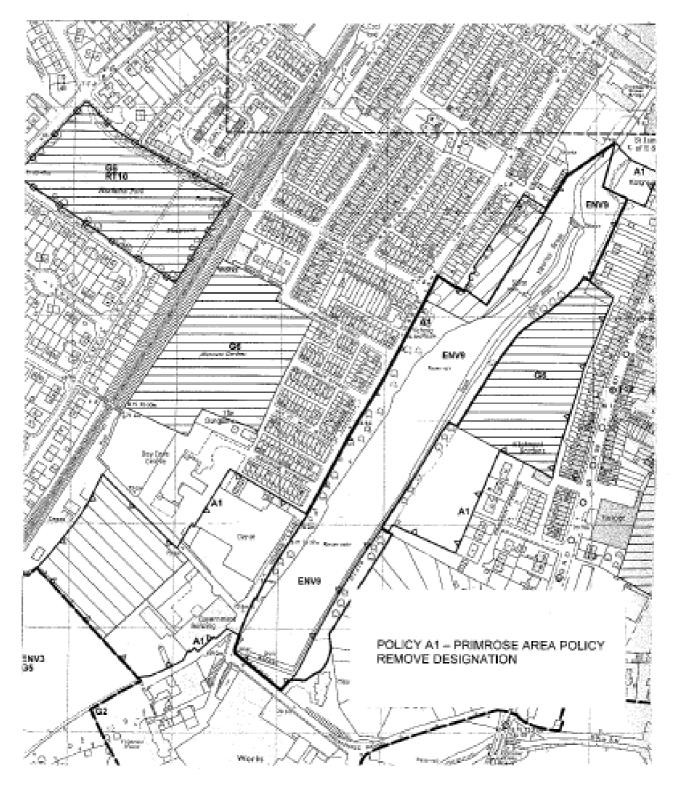
In some instances, the proposed Key Statements and Development Management policies will replace existing policies in the Districtwide Local Plan and as indicated this will lead to the appropriate reference being substituted although the designation will remain the same. In other instances, the new policy updates the approach or is a hybrid. In such circumstances, the Proposals Map will need to change to reflect this by alterations to the policy references and changes to the areas designated on the Proposals Map or Inset. Where such changes are required this would be undertaken through a separate DPD.

This occurs in relation to the areas shown on the Proposals Map and Inset Plans in relation to areas designated under Policy RT10 (Protecting recreational open space) and G6 (Essential Open Space) where there is some overlap and resultant changes to detailed site boundaries or a need to designate arases under the open space policies will be required.

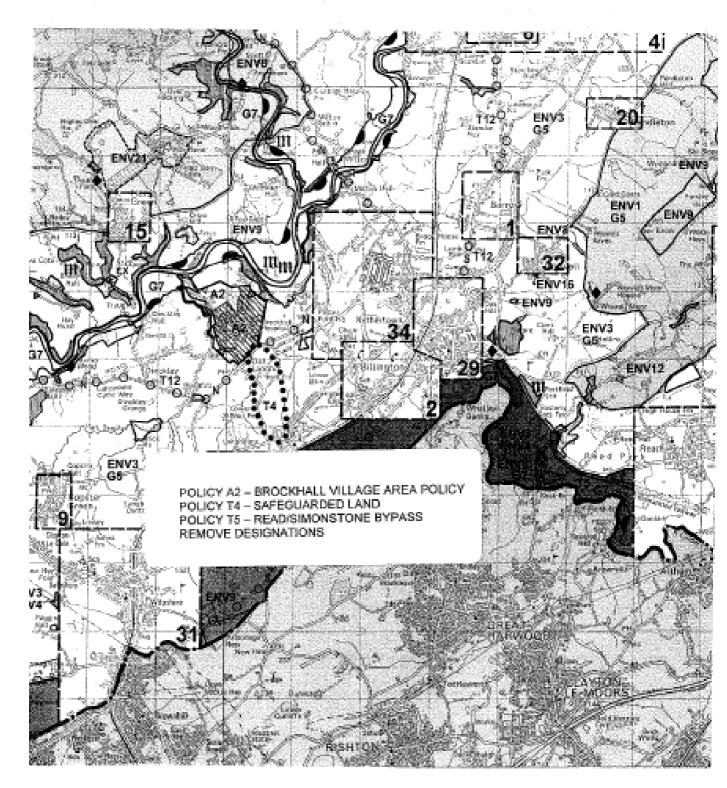
The Sites designated under Districtwide Policy RT10 will be referenced to reflect their protection under Policy DMB4 of the Core Strategy. Areas of land designated, as G6 will no longer be shown on the Proposals Map, as this policy is not replaced. Where sites currently identified under Districtwide Policy G6 comprise areas of public open space, recreational space or playing fields, they will be protected under the policy statements set out within the Core Strategy that protect open space. Other areas of land will be subject to the policies and criteria set out in the Core Strategy and proposals will be considered on their merits accordingly. The detailed boundaries and areas to be designated will be the subject of a separate Development Plan Document dealing with areas that are to be defined and designated as public open space, recreational space or playing fields.



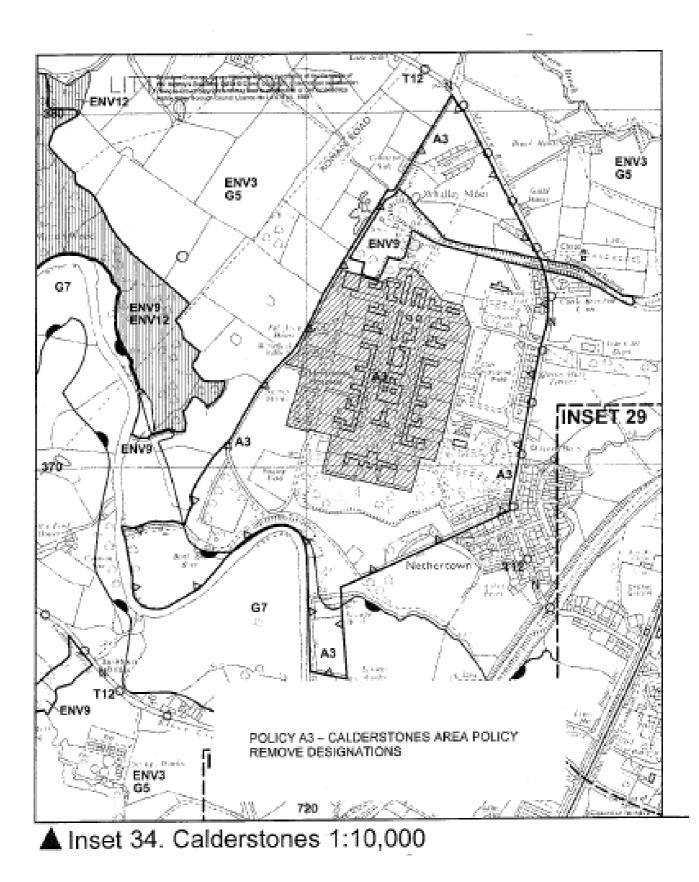




Reg19 draft - Changes to proposals map

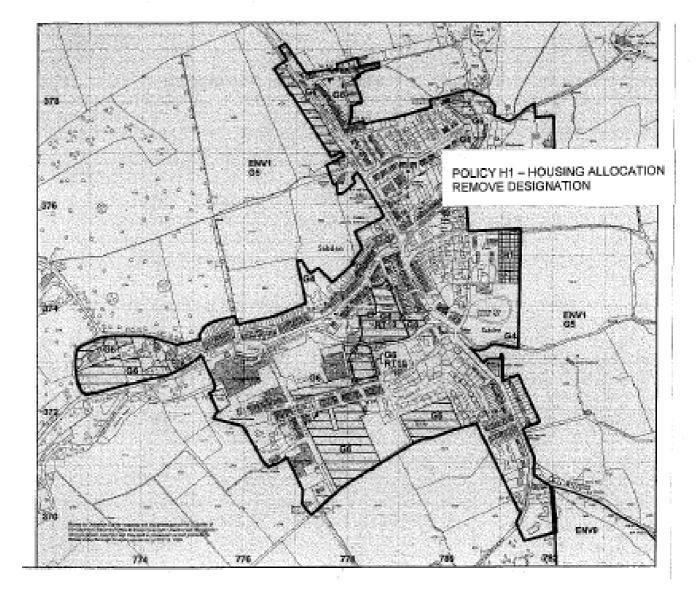


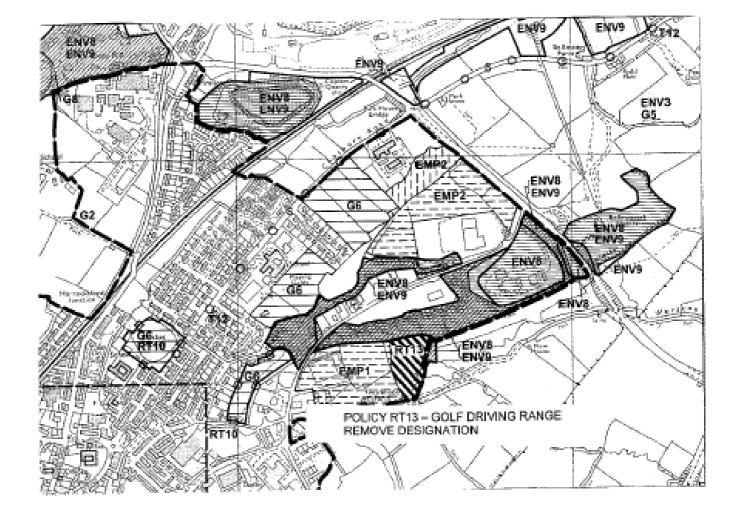
Reg19 draft - Changes to proposals map

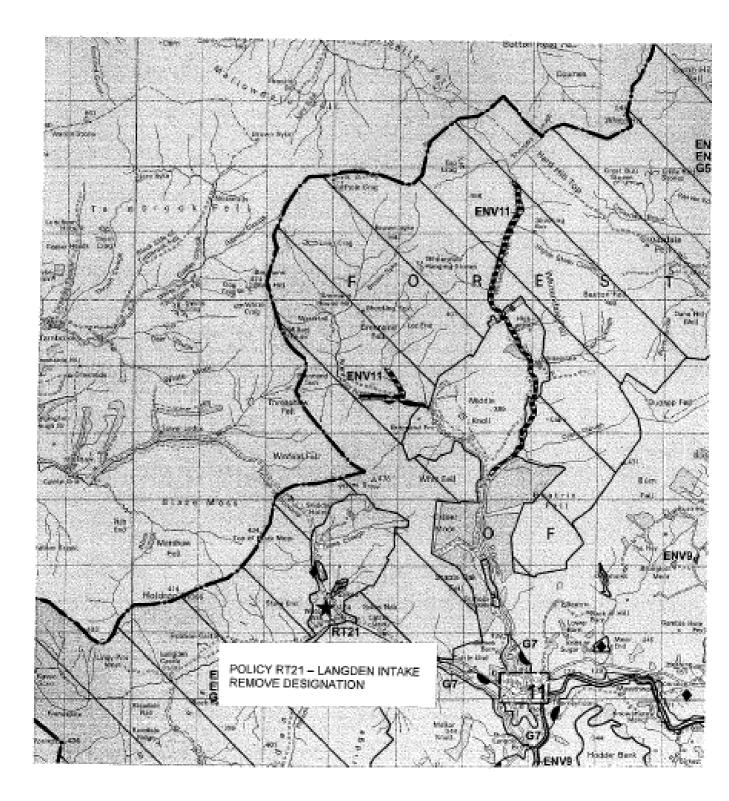


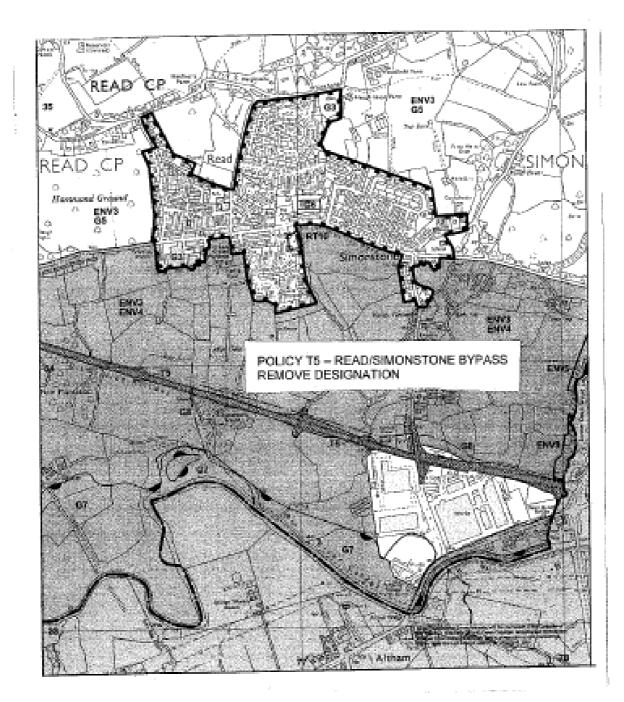


Reg19 draft - Changes to proposals map

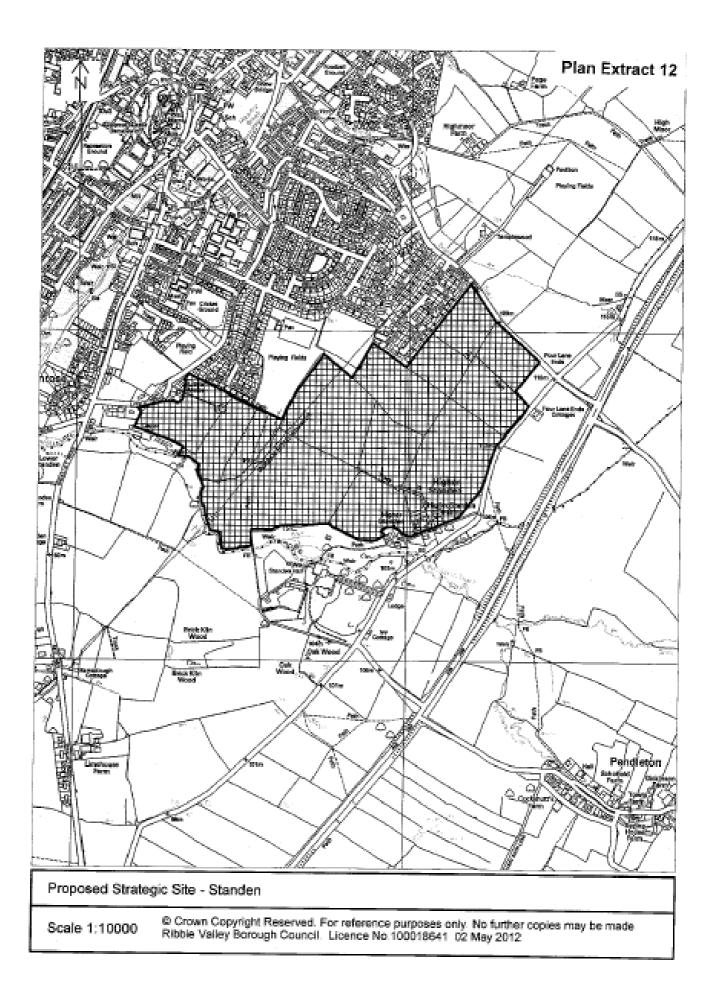


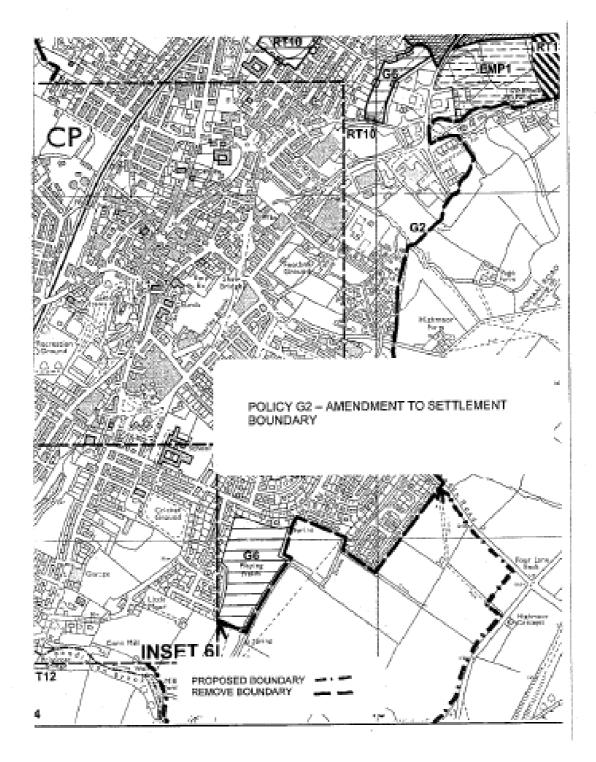




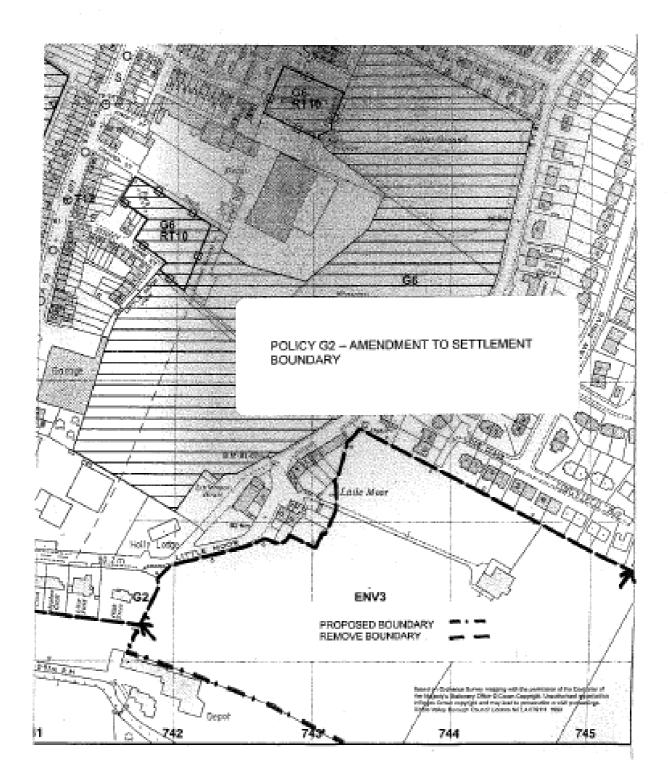


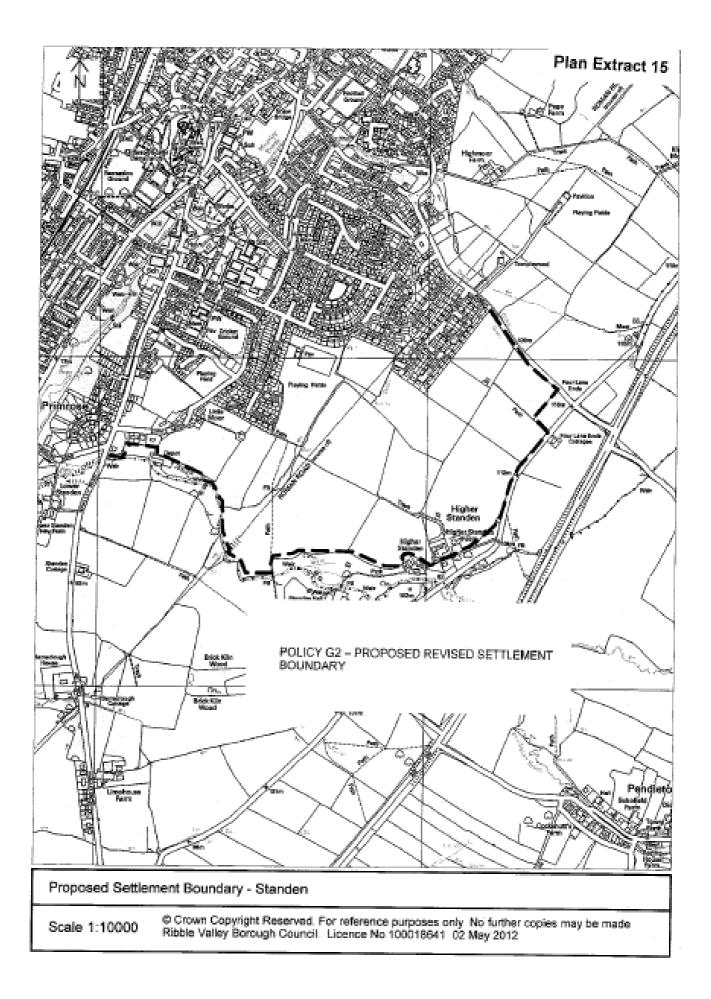






Reg19 draft - Changes to proposals map





APPENDIX 1

RIBBLE VALLEY BOROUGH COUNCIL

Schedule of Saved and Proposed Superseded Policies

On 28 September 2007 the Secretary of State wrote to Ribble Valley Borough Council and issued direction under paragraph 1(3) of Schedule 8 to the Planning and Compulsory Purchase Act 2004, saving a number of policies in the Ribble Valley Borough Council Districtwide Plan 1991-2006 (Adopted 1999) which would otherwise have expired. A list of the policies saved can be viewed on the Council's website and at the Council Offices, Church Walk, Clitheroe, Lancashire, BB7 2RA.

The draft Core Strategy contains policies that are intended to supersede the saved policies within the district wide local plan and these policies will no longer continue to be saved upon adoption of the Core Strategy. Such policies are listed in the table below.

Saved Local Plan Policy		Proposed Replacement Policy in Core Strategy
	General Policies	
G1	Development Control	DMG1
G2	Wilpshire, Clitheroe, Billington, Longridge and Whalley	DMG1, DMG2
G3	Mellor Brook, Read and Simonstone	DS1, DMG2
G4	Remainder of the settlements	DS1, DMG2
G5	Outside the main settlements	DS1, DMG2
G6	Essential Open Space	EN5, DMG1, DME4, DME2, DMB4
G11	Crime Prevention	DMG1
Environm	ent_	
ENV1	Area of Outstanding Natural Beauty (AONB)	EN2, DME2
ENV2	Forest of Bowland	EN2, DME2
ENV3	Open Countryside	EN2, DME2
ENV4	Green Belt	EN1
ENV5	Open Land	NO LONGER APPLICABLE NOT REPLACED
ENV6	Agricultural Land	DME3
ENV7	Species Protection	EN4, DME3
ENV8	Sites of Special Scientific Interest	EN4, DME3
ENV9	Other Important Wildlife Sites	EN4, DME3
ENV10	Nature Conservation	EN4, DME3
ENV11	Regional Important Geological Sites	EN4, DME3
ENV12	Ancient Woodland	EN4, DME1
ENV13	Landscape Protection	EN2
ENV14	Archaeology and Historic Heritage	EN5, DME4
ENV16	Conservation Development Control	EN5, DME4
ENV17	Conservation Additional Information	EN5, DME4
ENV18	Demolition of Buildings within a Conservation Area	EN5, DME4
ENV19	Development of Listed Buildings	EN5, DME4

EINV20 Buildings ENS, DME4 ENV21 Historic Parks and Gardens ENS, DME4 ENV23 Telecommunications ENS, DME4 ENV24 Renewable Energy EN3, DME5 ENV26 Wind Energy EN3, DME5 ENV26 Wind Energy EN3, DME5 Housing H H H3, H4, Conditions to Agricultural Dwellings NO LONGER APPLICABLE NOT REPLACED H9 Extended Family Accommodation DMH3 H10 Residential Extensions DMH5 H12 Curtilage Extensions DMH5 H14 Rebuilding/Replacement Dwellings in the Countyside DMH5 H14 Rebuilding/Replacement Dwellings in the Countyside DMH5 H14 Rebuilding/Replacement Dwellings in the Countyside DMH5 H15 Barn Conversions - Location DMH3, DMH4, DMG1 H17 Barn Conversions - Design DMH3, DMH4, DMG1 H19 Stites Outside Settlements + on all sites H3, DMH1 M22 Gypsy Sites H4, DMH2 H23 Removal of Holiday Let Conditions DS1, DMG2, DMH3, DMH4, DMG1 H29 Supplementary Information DMH1 H22 Gypsy Sites H4, DMH2 H23 Removal		Demolition (or partial) of Listed	
ENV21 Historic Parks and Gardens EN5, DME4 ENV23 Telecommunications REPLACED ENV24 Renewable Energy EN3, DME5 ENV25 Assessment for Renewable Energy EN3, DME5 ENV26 Wind Energy EN3, DME5 Housing H2 Dwellings in the Open Countryside DMH3 H3, H4, H5, H6 Conditions to Agricultural Dwellings NO LONGER APPLICABLE NOT REPLACED H9 Extended Family Accommodation DMG1 H12 Curtilage Extensions DMH5 H14 Rebuilding/Replacement Dwellings in the Countryside DMH5 H15 Barn Conversions - Location DMH3, DMH4, DMG1 H16 Barn Conversions - Design DMH3, DMH4, DMG1 H17 Barn Conversions - Design DMH3, DMH4, DMG1 H19 Housing Needs Large Sites in Main Settlements H3, DMH1 Sites Outside Settlements + on all sites other than infill plots within village boundaries H3, DMH1 H22 Gypsy Sites H4, DMH2 H23 Removal of Holiday Let Conditions DS1, DMG2, DMH3, DMH4, DMG1 H24 Salthill Site EC1	ENV20		EN5, DME4
ENV23 Telecommunications NO LONGER APPLICABLE NOT REPLACED ENV24 Renewable Energy EN3, DME5 ENV26 Assessment for Renewable Energy EN3, DME5 ENV26 Wind Energy EN3, DME5 Housing H EN3, DME5 H2 Dwellings in the Open Countryside DMH3 H3, H4, H3, H4, F16, H6 Conditions to Agricultural Dwellings NO LONGER APPLICABLE NOT REPLACED H9 Extended Family Accommodation DMH5 H12 Curtilage Extensions DMH5 H14 Rebuilding/Replacement Dwellings in the Countryside DMH5 H15 Barn Conversions - Location DMH3, DMH4, DMG1 H16 Barn Conversions - Design DMH3, DMH4, DMG1 H17 Barn Conversions - Design DMH3, DMH4, DMG1 H19 Settlements H3, DMH1 Sites Outside Settlements + on all sites dth4, DMH2 H22 Gypsy Sites H4, DMH2 H23 Removal of Holiday Let Conditions DS1, DMG2, DMH3, DMH4, DMG1 H423 Removal of Holiday Let Conditions DS1, D	ENV21		EN5. DME4
ENV24 Renewable Energy EN3, DME5 ENV26 Assessment for Renewable Energy EN3, DME5 ENV26 Wind Energy EN3, DME5 Housing DWellings in the Open Countryside DMH3 H3, H4, Conditions to Agricultural Dwellings NO LONGER APPLICABLE NOT REPLACED H9 Extended Family Accommodation DMG1 H10 Residential Extensions DMH5 H12 Curtilage Extensions DMH5 H14 Rebuilding/Replacement Dwellings in the Countryside DMH5 H15 Barn Conversions - Location DMH3, DMH4, DMG1 H16 Barn Conversions - Design DMH3, DMH4, DMG1 H17 Barn Conversions - Design DMH3, DMH4, DMG1 H19 Housing Needs Large Sites in Main Settlements H3, DMH1 H20 other than infill plots within village boundaries H4, DMH2 H21 Supplementary Information DMH1 H22 Gypsy Sites H4, DMH2 H23 Removal of Holiday Let Conditions DS1, DMG2, DMH3, DMH4, DMG1 Industrial Employment EC1 EMP2 + Extensions/Expansions outside the Settlement EC1, DMB1		Tala a su su su la classa	
ENV25 Assessment for Renewable Energy EN3, DME5 ENV26 Wind Energy EN3, DME5 Housing Dwellings in the Open Countryside DMH3 H3, H4, H5, H6 Conditions to Agricultural Dwellings NO LONGER APPLICABLE NOT REPLACED H9 Extended Family Accommodation DMG1 H10 Residential Extensions DMH5 H12 Curtilage Extensions DMH5 H14 Rebuilding/Replacement Dwellings in the Countryside DMH5 H15 Barn Conversions – Location DMH3, DMH4, DMG1 H16 Barn Conversions – Design DMH3, DMH4, DMG1 H17 Barn Conversions – Design DMH3, DMH4, DMG1 H19 Housing Needs Large Sites in Main Settlements H3, DMH1 H21 Supplementary Information DMH1 H22 Gypsy Sites H4, DMH2 H23 Removal of Holiday Let Conditions DS1, DMG2, DMH3, DMH4, DMG1 H22 Gypsy Sites H4, DMH2 H23 Removal of Holiday Let Conditions DS1, DMG2, DMH3, DMH4, DMG1 H24 Chapel Hill EC1 EMP24 Salthill Site E	ENV23	lelecommunications	REPLACED
ENV25 Assessment for Renewable Energy EN3, DME5 ENV26 Wind Energy EN3, DME5 Housing Dwellings in the Open Countryside DMH3 H3, H4, H5, H6 Conditions to Agricultural Dwellings NO LONGER APPLICABLE NOT REPLACED H9 Extended Family Accommodation DMG1 H10 Residential Extensions DMH5 H12 Curtilage Extensions DMH5 H14 Rebuilding/Replacement Dwellings in the Countryside DMH5 H15 Barn Conversions – Location DMH3, DMH4, DMG1 H16 Barn Conversions – Design DMH3, DMH4, DMG1 H17 Barn Conversions – Design DMH3, DMH4, DMG1 H19 Housing Needs Large Sites in Main Settlements H3, DMH1 H20 other than infill plots within village boundaries H3, DMH1 H21 Supplementary Information DMH1 H22 Gypsy Sites H4, DMH2 H23 Removal of Holiday Let Conditions DS1, DMG2, DMH3, DMH4, DMG1 H22 Gypsy Sites H4, DMH2 H23 Retoreal of Holiday Let Conditions DS1, DMG2, DMH3, DMH4, DMG1 H42 <td>ENV24</td> <td>Renewable Energy</td> <td>EN3, DME5</td>	ENV24	Renewable Energy	EN3, DME5
ENV26 Wind Energy EN3, DME5 Housing Dwellings in the Open Countryside DMH3 H3, H4, Conditions to Agricultural Dwellings NO LONGER APPLICABLE NOT REPLACED H9 Extended Family Accommodation DMG1 H10 Residential Extensions DMH5 H112 Curtilage Extensions DMH5 H14 Rebuilding/Replacement Dwellings in the Countryside DMH5 H15 Barn Conversions – Location DMH3, DMH4, DMG1 H16 Barn Conversions – Building DMH3, DMH4, DMG1 H17 Barn Conversions – Design DMH3, DMH4, DMG1 H19 Housing Needs Large Sites in Main Settlements H3, DMH1 Sites Outside Settlements + on all sites other than infill plots within village boundaries H4, DMH2 H22 Gypsy Sites H4, DMH2 H23 Removal of Holiday Let Conditions DS1, DMG2, DMH3, DMH4, DMG1 H24 Chapel Hill EC1 EMP24 Salthill Site EC1 EMP24 Shapeloyment EC1, DMB1 EMP4 Chapel Hill EC1 EMP4 Chapel Hill EC1, DMB1 <td>ENV25</td> <td></td> <td>EN3, DME5</td>	ENV25		EN3, DME5
H2Dwellings in the Open CountrysideDMH3H3, H4, H5, H6Conditions to Agricultural DwellingsNO LONGER APPLICABLE NOT REPLACEDH9Extended Family AccommodationDMG1H10Residential ExtensionsDMH5H12Curtilage ExtensionsDMH5H14Rebuilding/Replacement Dwellings in the CountrysideDMH5H15Barn Conversions - LocationDMH3, DMH4, DMG1H16Barn Conversions - DesignDMH3, DMH4, DMG1H17Barn Conversions - DesignDMH3, DMH4, DMG1H19Housing Needs Large Sites in Main SettlementsH3, DMH1Sites Outside Settlements + on all sites other than infill plots within village boundariesDMH1H22Gypsy SitesH4, DMH2H23Removal of Holiday Let ConditionsDS1, DMG2, DMH3, DMH4, DMG1Industrial EmploymentEC1EMP2 + EMP3Salthill SiteEC1EMP4Chapel HillEC1EMP7Extensions/Expansions Outside the SettlementsEC1, DMB1EMP8Extensions/Expansions Outside the SettlementEC1, DMB1EMP11Loss of Land for Employment UseEC1, DMB1EMP12Proposed Agricultural DiversificationEC1EMP12Proposed Agricultural DiversificationEC1Recreation and TourismRecreation and TourismEC3, DMB3	ENV26	Wind Energy	EN3, DME5
H3, H4, H5, H6 Conditions to Agricultural Dwellings NO LONGER APPLICABLE NOT REPLACED H9 Extended Family Accommodation DMG1 H10 Residential Extensions DMH5 H12 Curtilage Extensions DMH5 H14 Rebuilding/Replacement Dwellings in the Countryside DMH5 H15 Barn Conversions - Location DMH3, DMH4, DMG1 H16 Barn Conversions - Design DMH3, DMH4, DMG1 H17 Barn Conversions - Design DMH3, DMH4, DMG1 H19 Housing Needs Large Sites in Main Settlements H3, DMH1 Sites Outside Settlements + on all sites other than infill plots within village boundaries H3, DMH1 H22 Gypsy Sites H4, DMH2 H23 Removal of Holiday Let Conditions DS1, DMG2, DMH3, DMH4, DMG1 Industrial Employment EC1 EMP2 + EMP3 Salthill Site EC1 EMP4 Chapel Hill EC1 EMP7 Extensions/Expansions within the Main Settlement EC1, DMB1 EMP8 Sattelements EC1, DMB1 EMP9 The Conversion of Barns and Other Rural Buildings for Employment EC1, DMB1 E	Housing	<u>.</u>	
H5, H6Conditions to Agricultural DwellingsREPLACEDH9Extended Family AccommodationDMG1H10Residential ExtensionsDMH5H12Curtilage ExtensionsDMH5H14Rebuilding/Replacement Dwellings in the CountrysideDMH5H15Barn Conversions – LocationDMH3, DMH4, DMG1H16Barn Conversions – DesignDMH3, DMH4, DMG1H17Barn Conversions – DesignDMH3, DMH4, DMG1H19Housing Needs Large Sites in Main SettlementsH3, DMH1H20other than infill plots within village boundariesH3, DMH1H22Gypsy SitesH4, DMH2H23Removal of Holiday Let ConditionsDS1, DMG2, DMH3, DMH4, DMG1Industrial EmploymentEC1EMP2 + SettlementsEC1EMP4Chapel HillEC1EMP7Extensions/Expansions outside the SettlementsEC1, DMB1EMP8Extensions/Expansions Outside the SettlementsEC1, DMB1EMP11Loss of Land for EmploymentEC1, DMB1EMP12Proposed Agricultural DiversificationEC1Rereation and TourismRecreation and TourismEC1Rereation and TourismReconversion of Barns and Other Rural Buildings for EmploymentEC1, DMB1EMP12Proposed Agricultural DiversificationEC1Rereation and TourismRecreation and TourismRecreation and TourismRt1General PolicyEC3, DMB3	H2	Dwellings in the Open Countryside	DMH3
H10 Residential Extensions DMH5 H12 Curtilage Extensions DMH5 H14 Rebuilding/Replacement Dwellings in the Countryside DMH5 H15 Barn Conversions – Location DMH3, DMH4, DMG1 H16 Barn Conversions – Design DMH3, DMH4, DMG1 H17 Barn Conversions – Design DMH3, DMH4, DMG1 H19 Housing Needs Large Sites in Main Settlements H3, DMH1 W12 Gypsy Sites H3, DMH1 H20 other than infill plots within village boundaries H3, DMH1 H21 Supplementary Information DMH1 H22 Gypsy Sites H4, DMH2 H23 Removal of Holiday Let Conditions DS1, DMG2, DMH3, DMH4, DMG1 Industrial Employment EC1 EMP2 + EMP3 Salthill Site EC1 EMP4 Chapel Hill EC1 EMP4 Chapel Hill EC1, DMB1 EMP4 Settlements EC1, DMB1 EMP9 The Conversion of Barns and Other Rural Buildings for Employment Use EC1, DMB1 EMP11 Loss of Land for Employment Use EC1, DMB1 EMP12		Conditions to Agricultural Dwellings	
H12 Curtilage Extensions DMH5 H14 Rebuilding/Replacement Dwellings in the Countryside DMH5 H15 Barn Conversions – Location DMH3, DMH4, DMG1 H16 Barn Conversions – Building DMH3, DMH4, DMG1 H17 Barn Conversions – Design DMH3, DMH4, DMG1 H17 Barn Conversions – Design DMH3, DMH4, DMG1 H19 Housing Needs Large Sites in Main Settlements H3, DMH1 H20 other than infill plots within village boundaries H3, DMH1 H21 Supplementary Information DMH1 H22 Gypsy Sites H4, DMH2 H23 Removal of Holiday Let Conditions DS1, DMG2, DMH3, DMH4, DMG1 Industrial Employment EC1 EMP2 + EMP3 Salthill Site EC1 EMP4 Chapel Hill EC1 EMP7 Extensions/Expansions Outside the Settlements EC1, DMB1 EMP9 The Conversion of Barns and Other Rural Buildings for Employment Use EC1, DMB1 EMP11 Loss of Land for Employment Use EC1 EMP12 Proposed Agricultural Diversification EC1 Recreation and Tourism <	H9	Extended Family Accommodation	DMG1
H14Rebuilding/Replacement Dwellings in the CountrysideDMH5H15Barn Conversions – LocationDMH3, DMH4, DMG1H16Barn Conversions – BuildingDMH3, DMH4, DMG1H17Barn Conversions – DesignDMH3, DMH4, DMG1H19Housing Needs Large Sites in Main SettlementsH3, DMH1Sites Outside Settlements + on all sites other than infill plots within village boundariesH3, DMH1H20Sites Outside Settlements + on all sites other than infill plots within village boundariesH3, DMH1H22Gypsy SitesH4, DMH2H23Removal of Holiday Let ConditionsDS1, DMG2, DMH3, DMH4, DMG1Industrial EmploymentEC1EMP2 + EMP3Salthill SiteEC1EMP4Chapel HillEC1EMP4Chapel HillEC1, DMB1EMP7Extensions/Expansions Outside the SettlementEC1, DMB1EMP8Extensions of Barns and Other Rural Buildings for Employment UseEC1, DMB1EMP11Loss of Land for EmploymentEC1, DMB1EMP12Proposed Agricultural DiversificationEC1Recreation and Tourism RT1General PolicyEC3, DMB3	H10	Residential Extensions	DMH5
H14 the Countryside DMHS H15 Barn Conversions – Location DMH3, DMH4, DMG1 H16 Barn Conversions – Design DMH3, DMH4, DMG1 H17 Barn Conversions – Design DMH3, DMH4, DMG1 H19 Housing Needs Large Sites in Main Settlements H3, DMH1 Sites Outside Settlements + on all sites boundaries H3, DMH1 H20 other than infill plots within village boundaries H3, DMH1 H21 Supplementary Information DMH1 H22 Gypsy Sites H4, DMH2 H23 Removal of Holiday Let Conditions DS1, DMG2, DMH3, DMH4, DMG1 Industrial Employment EC1 EMP2 + EMP3 Salthill Site EC1 EMP4 Chapel Hill EC1 EMP7 Extensions/Expansions within the Main Settlement EC1, DMB1 EMP8 Extensions of Barns and Other Rural Buildings for Employment Use EC1, DMB1 EMP11 Loss of Land for Employment EC1, DMB1 EMP12 Proposed Agricultural Diversification EC1 Recreation and Tourism RC1 General Policy <td>H12</td> <td>Curtilage Extensions</td> <td>DMH5</td>	H12	Curtilage Extensions	DMH5
H16Barn Conversions – BuildingDMH3, DMH4, DMG1H17Barn Conversions – DesignDMH3, DMH4, DMG1H19Housing Needs Large Sites in Main SettlementsH3, DMH1H20Sites Outside Settlements + on all sites boundariesH3, DMH1H21Supplementary InformationDMH1H22Gypsy SitesH4, DMH2H23Removal of Holiday Let ConditionsDS1, DMG2, DMH3, DMH4, DMG1Industrial EmploymentEC1EMP2 + EMP3Satthill SiteEC1EMP4Chapel HillEC1EMP7Extensions/Expansions within the Main SettlementEC1, DMB1EMP8Extensions/Expansions Outside the SettlementsEC1, DMB1EMP9The Conversion of Barns and Other Rural Buildings for Employment UseEC1, DMB1EMP11Loss of Land for Employment UseEC1, DMB1EMP12Proposed Agricultural DiversificationEC1Recreation and Tourism RT1General PolicyEC3, DMB3	H14		DMH5
H17Barn Conversions – DesignDMH3, DMH4, DMG1H19Housing Needs Large Sites in Main SettlementsH3, DMH1Sites Outside Settlements + on all sites other than infill plots within village boundariesH3, DMH1H20other than infill plots within village boundariesH3, DMH1H21Supplementary InformationDMH1H22Gypsy SitesH4, DMH2H23Removal of Holiday Let ConditionsDS1, DMG2, DMH3, DMH4, DMG1Industrial EmploymentEC1EMP2 + EMP3Satthill SiteEC1EMP4Chapel HillEC1EMP7Extensions/Expansions within the Main SettlementEC1, DMB1EMP8Extensions/Expansions Outside the SettlementsEC1, DMB1EMP9The Conversion of Barns and Other Rural Buildings for Employment UseEC1, DMB1EMP11Loss of Land for EmploymentEC1, DMB1EMP12Proposed Agricultural DiversificationEC1Recreation and Tourism RT1General PolicyEC3, DMB3	H15	Barn Conversions – Location	DMH3, DMH4, DMG1
H19Housing Needs Large Sites in Main SettlementsH3, DMH1H19Sites Outside Settlements + on all sites other than infill plots within village boundariesH3, DMH1H20Sites Outside Settlements + on all sites other than infill plots within village boundariesH3, DMH1H21Supplementary InformationDMH1H22Gypsy SitesH4, DMH2H23Removal of Holiday Let ConditionsDS1, DMG2, DMH3, DMH4, DMG1Industrial EmploymentEC1EMP2 + EMP3Salthill SiteEC1EMP4Chapel HillEC1EMP7Extensions/Expansions within the Main SettlementEC1, DMB1EMP8Extensions/Expansions Outside the SettlementsEC1, DMB1EMP9The Conversion of Barns and Other Rural Buildings for Employment UseEC1, DMB1EMP11Loss of Land for EmploymentEC1, DMB1EMP12Proposed Agricultural DiversificationEC1Recreation and TourismRC3, DMB3		Barn Conversions – Building	
H19SettlementsH3, DMH1H20Sites Outside Settlements + on all sites other than infill plots within village boundariesH3, DMH1H21Supplementary InformationDMH1H22Gypsy SitesH4, DMH2H23Removal of Holiday Let ConditionsDS1, DMG2, DMH3, DMH4, DMG1Industrial EmploymentEC1EMP2 + EMP3Salthill SiteEC1EMP4Chapel HillEC1EMP7Extensions/Expansions within the Main SettlementEC1, DMB1EMP8Extensions/Expansions Outside the SettlementsEC1, DMB1EMP9The Conversion of Barns and Other Rural Buildings for Employment UseEC1, DMB1EMP11Loss of Land for EmploymentEC1, DMB1EMP12Proposed Agricultural DiversificationEC1Recreation and TourismRt1General Policy	H17	Barn Conversions – Design	DMH3, DMH4, DMG1
H20other than infill plots within village boundariesH3, DMH1H21Supplementary InformationDMH1H22Gypsy SitesH4, DMH2H23Removal of Holiday Let ConditionsDS1, DMG2, DMH3, DMH4, DMG1Industrial EmploymentEC1EMP2 + EMP3Salthill SiteEC1EMP4Chapel HillEC1EMP7Extensions/Expansions within the Main SettlementEC1, DMB1EMP8Extensions/Expansions Outside the SettlementsEC1, DMB1EMP9The Conversion of Barns and Other Rural Buildings for Employment UseEC1, DMB1EMP11Loss of Land for EmploymentEC1, DMB1EMP12Proposed Agricultural DiversificationEC1Recreation and TourismRT1General Policy	H19		H3, DMH1
H22Gypsy SitesH4, DMH2H23Removal of Holiday Let ConditionsDS1, DMG2, DMH3, DMH4, DMG1Industrial EmploymentDS1, DMG2, DMH3, DMH4, DMG1EMP2 + EMP3Salthill SiteEC1EMP4Chapel HillEC1EMP7Extensions/Expansions within the Main SettlementEC1, DMB1EMP8Extensions/Expansions Outside the SettlementsEC1, DMB1EMP9The Conversion of Barns and Other Rural Buildings for Employment UseEC1, DMB1EMP11Loss of Land for EmploymentEC1, DMB1EMP12Proposed Agricultural DiversificationEC1RT1General PolicyEC3, DMB3	H20	other than infill plots within village	H3, DMH1
H22Gypsy SitesH4, DMH2H23Removal of Holiday Let ConditionsDS1, DMG2, DMH3, DMH4, DMG1Industrial EmploymentDS1, DMG2, DMH3, DMH4, DMG1EMP2 + EMP3Salthill SiteEC1EMP4Chapel HillEC1EMP7Extensions/Expansions within the Main SettlementEC1, DMB1EMP8Extensions/Expansions Outside the SettlementsEC1, DMB1EMP9The Conversion of Barns and Other Rural Buildings for Employment UseEC1, DMB1EMP11Loss of Land for EmploymentEC1, DMB1EMP12Proposed Agricultural DiversificationEC1RT1General PolicyEC3, DMB3	H21	Supplementary Information	DMH1
H23Removal of Holiday Let ConditionsDS1, DMG2, DMH3, DMH4, DMG1Industrial EmploymentEMP3EMP2 + EMP3Salthill SiteEC1EMP4Chapel HillEC1EMP7Extensions/Expansions within the Main SettlementEC1, DMB1EMP8Extensions/Expansions Outside the SettlementsEC1, DMB1EMP9The Conversion of Barns and Other Rural Buildings for Employment UseEC1, DMB1EMP11Loss of Land for EmploymentEC1, DMB1EMP12Proposed Agricultural DiversificationEC1RT1General PolicyEC3, DMB3	H22		H4, DMH2
Industrial EmploymentECIEMP2 + EMP3Salthill SiteEC1EMP4Chapel HillEC1EMP7Extensions/Expansions within the Main SettlementEC1, DMB1EMP8Extensions/Expansions Outside the SettlementsEC1, DMB1EMP9The Conversion of Barns and Other Rural Buildings for Employment UseEC1, DMB1EMP11Loss of Land for EmploymentEC1, DMB1EMP12Proposed Agricultural DiversificationEC1RT1General PolicyEC3, DMB3	H23		DS1, DMG2, DMH3, DMH4, DMG1
EMP3Saithill SiteEC1EMP4Chapel HillEC1EMP7Extensions/Expansions within the Main SettlementEC1, DMB1EMP8Extensions/Expansions Outside the SettlementsEC1, DMB1EMP9The Conversion of Barns and Other Rural Buildings for Employment UseEC1, DMB1EMP11Loss of Land for EmploymentEC1, DMB1EMP12Proposed Agricultural DiversificationEC1, DMB1RT1General PolicyEC3, DMB3	Industrial E		
EMP7Extensions/Expansions within the Main SettlementEC1, DMB1EMP8Extensions/Expansions Outside the SettlementsEC1, DMB1EMP9The Conversion of Barns and Other Rural Buildings for Employment UseEC1, DMB1EMP11Loss of Land for EmploymentEC1, DMB1EMP12Proposed Agricultural DiversificationEC1Recreation and Tourism RT1General PolicyEC3, DMB3		Salthill Site	EC1
EMP7SettlementEC1, DMB1EMP8Extensions/Expansions Outside the SettlementsEC1, DMB1EMP9The Conversion of Barns and Other Rural Buildings for Employment UseEC1, DMB1EMP11Loss of Land for Employment UseEC1, DMB1EMP12Proposed Agricultural DiversificationEC1Recreation and TourismEC3, DMB3	EMP4	Chapel Hill	EC1
EMP8SettlementsEC1, DMB1EMP9The Conversion of Barns and Other Rural Buildings for Employment UseEC1, DMB1EMP11Loss of Land for EmploymentEC1, DMB1EMP12Proposed Agricultural DiversificationEC1Recreation and TourismRT1General Policy	EMP7		EC1, DMB1
EMP9Rural Buildings for Employment UseEC1, DMB1EMP11Loss of Land for EmploymentEC1, DMB1EMP12Proposed Agricultural DiversificationEC1Recreation and TourismEC3, DMB3	EMP8		EC1, DMB1
EMP11Loss of Land for EmploymentEC1, DMB1EMP12Proposed Agricultural DiversificationEC1Recreation and TourismRT1General PolicyEC3, DMB3	EMP9		EC1, DMB1
Recreation and Tourism RT1 General Policy EC3, DMB3	EMP11	Loss of Land for Employment	EC1, DMB1
RT1 General Policy EC3, DMB3	EMP12		EC1
	Recreation	and Tourism	
	RT1	General Policy	EC3, DMB3
	RT2	Small Hotels and Guest Houses	EC3, DMB3
RT3 The Conversion of Buildings for Tourism EC3, DMB3		The Conversion of Buildings for Tourism	
RT4 Camping Barns EC3, DMB3			
RT5 Caravans EC3, DMB3		Caravans	EC3, DMB3
RT6 Touring Caravans EC3, DMB3			
RT8 Open Space DMG1, DMB4			
RT10 Protect Open Space DMG1, DMG4		Protect Open Space	DMG1, DMG4
RT18 & Footpaths and Bridleways DMB5		Footpaths and Bridleways	DMB5
Transport and Mobility		and Mobility	
T1 Development Proposals DM12, DMG3			DM12, DMG3

T7	Parking Provision	DMG1, DMG3
T10	Provision of Stations at Gisburn and Chatburn	DM12
T11	Freight Transport	DMG3
<u>Shopping</u>		
S1	Within Main Shopping Centre, Clitheroe	EC2, DMR1
S2	Outside Main Shopping Area, Clitheroe	EC2, DMR1
S3	Shop Frontage	DMR1
S4	Whalley and Longridge	EC2, DMR2
S6	Change of Use	DMR2
S7	Farm Shops	DMR3
S10	Hot Food Takeaways	EC2, DMG1
S11	Temporary Retailing	EC2, DMG1
S15	Shutters	DMG1, EN5, DME4
Area Polici	<u>es</u>	
A1	Primrose Lodge	NO LONGER APPLICABLE NOT REPLACED
A2	Brockhall Village	NO LONGER APPLICABLE NOT REPLACED
A3	Calderstones	NO LONGER APPLICABLE NOT REPLACED