



www.ribblevalley.gov.uk

## REVIEW OF POLLING DISTRICTS AND POLLING PLACES AND POLLING STATIONS 2024

## Introduction

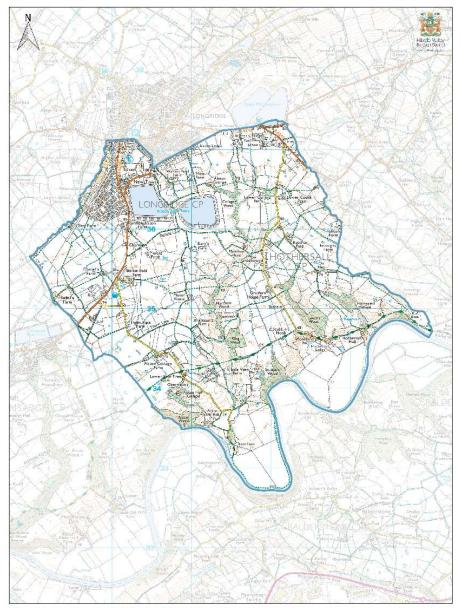
Within each local authority area, legislation requires councils to carry out reviews of the Polling Districts and Polling Places in that area. The Ribble Valley Borough Council area is divided into polling districts, with one or more polling districts making up a Ward, and with a polling place being an area or building within a polling district in which a polling station is situated.

The Electoral Registration and Administration Act 2013 governs the timings of compulsory reviews. The next compulsory review is due to commence in the 16-month period beginning on 1 October 2023. A council can conduct a review at any time, but it will still have to conduct a full review during the compulsory timeframe.

This document has been distributed to disability groups, charities, political parties, Ward Councillors, Parish Councils and County Councillors. The proposals within this document will be consulted on, and comments received will be considered before final recommendations are made.

Polling District and Polling Station Review 2024: Including (Acting) Returning Officer's Representation

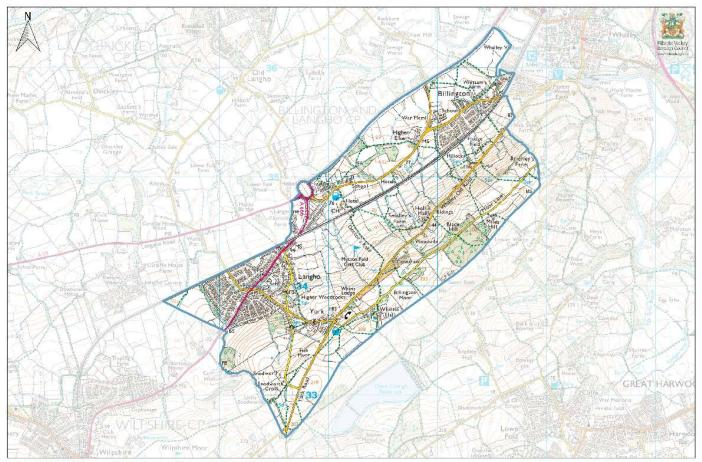
| Ward  | Alston and Hot                            | hersall   |                    |                     |                  |                        |                                   |         |  |
|---|---|---|--------------------|---------------------|------------------|------------------------|-----------------------------------|---------|--|
| Parliamentary   | Ribble Valley C                           | County Constituer   | псу                |                     |                  |                        |                                   |         |  |
| Constituency pre -  |   |   |                    |                     |                  |                        |                                   |         |  |
| boundary review<br>Future Parliamentary                   | Pibble Valley (                           | Ribble Valley County Constituency   |                    |                     |                  |                        |                                   |         |  |
| Constituency  |   |   | icy                |                     |                  |                        |                                   |         |  |
| Polling District, letters,<br>and name<br>1 December 2023 | Parish                                    | Polling place   | Disabled<br>Access | Total<br>Electorate | Postal<br>Voters | Voters<br>in<br>person | (Acting) Returning representation | Officer |  |
| <b>CG</b><br>Alston                                       | Alston Ward,<br>Longridge<br>Town Council | Uckton<br>Rooms, St<br>Lawrence<br>Church, 2<br>Lower Lane,<br>Longridge PR3<br>3SL | Yes                | 2086                | 261              | 1825                   | No comment                        |         |  |
| <b>CX1</b><br>Hothersall                                  | Hothersall                                | Uckton<br>Rooms, St<br>Lawrence<br>Church, 2<br>Lower Lane,<br>Longridge PR3<br>3SL | Yes                | 113                 | 24               | 88                     | No comment                        |         |  |



 Scale:
 1:19,304
 Alston & Hothersall Ward

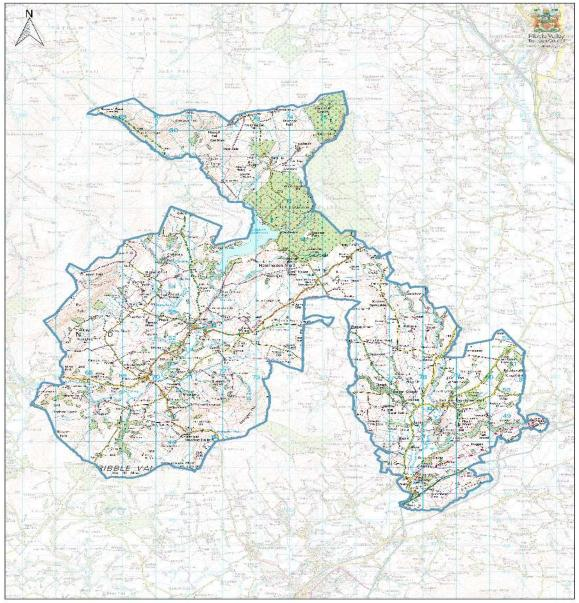
 Date:
 27 Apr 2018
 © Orom copyright and database rights 2019 Ordinance S., reg 100025641. You are permitted to use this data solely to a table you to reasond to, or interact with, the enganisation that provided you with the data. You are not permitted to copy, sub-kenned, distribution of the data to trut patters in any firm.

| Ward   | Billington &                              | Langho  |                    |                     |                  |                        |   |  |  |
|--|---|---|--------------------|---------------------|------------------|------------------------|---|--|--|
| Parliamentary<br>Constituency pre -<br>boundary review   |   | Ribble Valley County Constituency   |                    |                     |                  |                        |   |  |  |
| Future Parliamentary<br>Constituency                     | Ribble Valle                              | ey County Constituer  | псу                |                     |                  |                        |   |  |  |
| Polling District, letters<br>and name<br>1 December 2023 | Parish                                    | Polling place   | Disabled<br>Access | Total<br>Electorate | Postal<br>Voters | Voters<br>in<br>person | (Acting) Returning Offic<br>Representations |  |  |
| <b>DE</b><br>Billington                                  | Langho<br>Ward,<br>Billington<br>& Langho | Portakabin,<br>adjacent to<br>Hodgefield,<br>Billington<br>Gardens,<br>Billington, BB7<br>9LU | Yes                | 926                 | 84               | 842                    | No comment                                  |  |  |
| <b>DF</b><br>Langho                                      | Langho<br>Ward,<br>Billington<br>& Langho | Mytton Fold<br>Hotel, Whalley<br>Road, Langho,<br>Blackburn BB6<br>8AB                        | Yes                | 1625                | 206              | 1419                   | No comment                                  |  |  |



Scale: 1:15,340
Scale: 1:15,340
Billington & Langho Ward
Date: 27 Apr 2018
Correct construction of this data to find parts in any form.
Billington & Langho Ward
Construction of this data to find parts in any form.
Billington & Langho Ward
Construction of this data to find parts in any form.
Billington & Langho Ward
Construction of this data to find parts in any form.
Billington & Langho Ward
Construction of this data to find parts in any form.
Billington & Langho Ward
Construction of this data to find parts in any form.
Billington & Langho Ward
Construction of this data to find parts in any form.
Billington & Langho Ward
Construction of this data to find parts in any form.
Billington & Langho Ward
Construction of this data to find parts in any form.
Billington & Langho Ward
Construction of this data to find parts in any form.
Billington & Langho Ward
Construction of this data to find parts in any form.
Billington & Langho Ward
Construction of this data to find parts in any form.
Billington & Langho Ward
Construction of this data to find parts in any form.
Billington & Langho Ward
Construction of this data to find parts in any form.
Billington & Langho Ward
Construction of this data to find parts in any form.
Billington & Langho Ward
Construction of this data to find parts in any form.
Billington & Langho Ward
Construction of the data to find parts in any form.
Billington & Langho Ward
Construction of the data to find parts in any form.
Billington & Langho Ward
Construction of the data to find parts in any form.
Billington & Langho Ward
Construction of the data to find parts in any form.
Billington & Langho Ward
Construction of the data to find parts in any form.
Billington & Langho Ward
Construction of the data to find parts in any form.
Billington & Langho Ward
Construction of the data to find parts in any form.
Billington & Langho Ward
Construction of the data to find parts in any form.
Billington & Langho Ward
Construction of the data to find parts in any form.
Billington & Langho Ward
Construction of the da

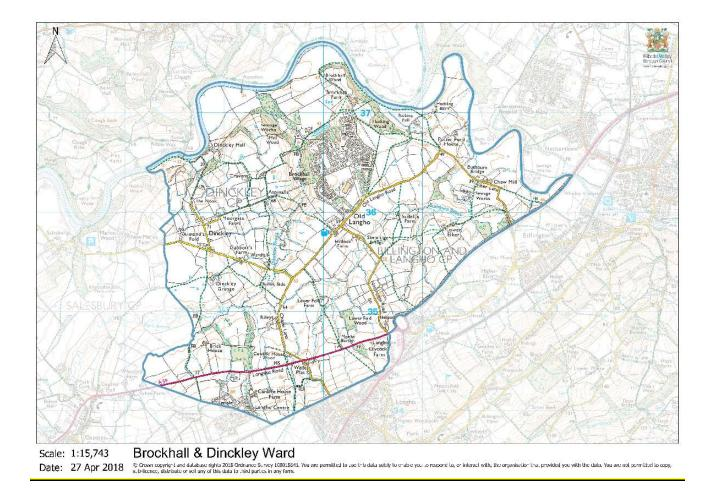
| Ward   | Bowland  |  |                    |                     |                  |                        |                                       |         |  |  |  |
|--|--|--|--------------------|---------------------|------------------|------------------------|---------------------------------------|---------|--|--|--|
| Parliamentary<br>Constituency pre -<br>boundary review | Ribble Valle   | Ribble Valley County Constituency  |                    |                     |                  |                        |                                       |         |  |  |  |
| Future Parliamentary<br>Constituency                   | Ribble Valle   | Ribble Valley County Constituency  |                    |                     |                  |                        |                                       |         |  |  |  |
| Polling District, letters and<br>name 1 December 2023  | Parish   | Polling place  | Disabled<br>Access | Total<br>Electorate | Postal<br>Voters | Voters<br>in<br>person | (Acting) Returning<br>Representations | Officer |  |  |  |
| <b>SD</b><br>Bolton By Bowland                         | Bolton By<br>Bowland<br>Gisburn<br>Forest and<br>Sawley  | Bolton By Bowland<br>Village Hall, Main<br>Street, Bolton By<br>Bowland BB7 4NS        | Yes                | 406                 | 34               | 372                    | No comment                            |         |  |  |  |
| <b>SJ</b><br>Newton in Bowland                         | Newton in<br>Bowland                                     | Newton in Bowland<br>Village Hall, Dunsop<br>Bridge Road, Newton<br>in Bowland BB7 3DZ | Yes                | 236                 | 18               | 218                    | No comment                            |         |  |  |  |
| <b>SF</b><br>Sawley                                    | Bolton By<br>Bowland,<br>Gisburn<br>Forest and<br>Sawley | Sawley Village Hall,<br>The Old School,<br>Sawley, BB7 4LE                             | Yes                | 284                 | 31               | 253                    | No comment                            |         |  |  |  |
| SI1<br>Easington                                       | Easington<br>Ward,<br>Slaidburn &<br>Easington           | Slaidburn Village Hall,<br>The Green, Slaidburn<br>BB7 3ES                             | Yes                | 49                  | 5                | 44                     | No comment                            |         |  |  |  |
| <b>Sla</b> idburn                                      | Slaidburn<br>Ward,<br>Slaidburn &<br>Easington           | Slaidburn Village Hall,<br>The Green, Slaidburn<br>BB7 3ES                             | Yes                | 229                 | 11               | 218                    | No comment                            |         |  |  |  |



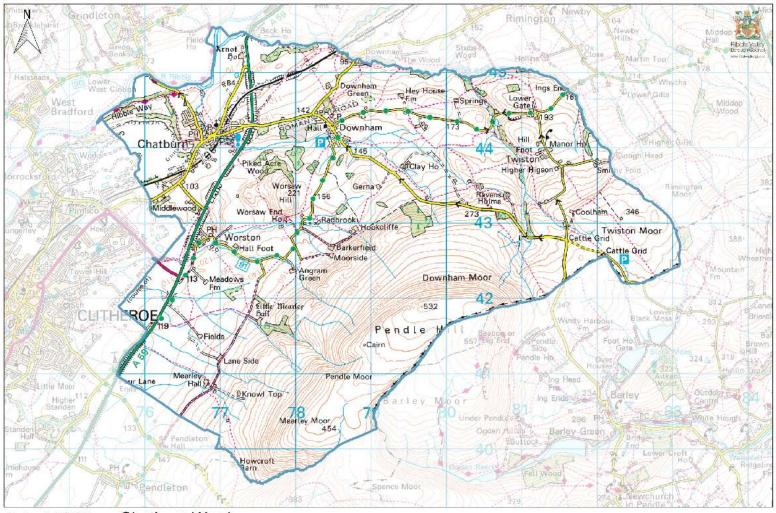
 Scale:
 1:59,207
 Bowland Ward

 Date:
 27 Apr 2018
 © Own copying it and database rights 2018 Ordinance Survey 100019641. You are permitted to use this data solely to a rable you to respond to, or interact with the organisation that provided you with the data. You are not permitted to copy, sub-licence, distribute or sell any of this data to third parties in any form.

| Ward   | Brockhall &  | Dinckley  |                        |                     |                  |                        |   |      |  |
|--|--|---|------------------------|---------------------|------------------|------------------------|---|------|--|
| -  | Ribble Valle   | ey County Constituend   | су.                    |                     |                  |                        |   |      |  |
| Constituency pre -<br>boundary review                  |  |   |                        |                     |                  |                        |   |      |  |
|  | Ribble Valle   | bble Valley County Constituency   |                        |                     |                  |                        |   |      |  |
| Polling District, letters, and<br>name 1 December 2023 | d Parish   | Polling place   | Disable<br>d<br>Access | Total<br>Electorate | Postal<br>Voters | Voters<br>in<br>person | (Acting) Returning Off<br>Representations | ïcer |  |
| <b>DK</b><br>Brockhall and Old Langho                  | Old<br>Langho<br>Ward,<br>Billingto<br>n &<br>Langho | The Avenue Hotel,<br>Brockhall,<br>Brockhall Village,<br>Old Langho, BB6<br>8AY | Yes                    | 1224                | 164              | 1160                   | No comment                                |      |  |
| <b>DG</b><br>Dinckley                                  | Dinckley   | The Avenue Hotel,<br>Brockhall,<br>Brockhall Village,<br>Old Langho, BB6<br>8AY | Yes                    | 86                  | 16               | 70                     | No comment                                |      |  |



| Ward  |                    | Chatbur  | n  |                    |                     |                  |                        |  |
|---|--------------------|----------|--|--------------------|---------------------|------------------|------------------------|--|
| Parliamentary   |                    | Ribble V | alley County Constituend   | су                 |                     |                  |                        |  |
| Constituency pre -                                      |                    |          |  |                    |                     |                  |                        |  |
| boundary review   |                    |          |  |                    |                     |                  |                        |  |
| Future Parliamenta                                      | ary                | Pendle a | & Clitheroe County Const   | ituency            |                     |                  |                        |  |
| Constituency  |                    |          |  |                    |                     |                  |                        |  |
| Polling District<br>letters and name 1<br>December 2023 | Parish             |          | Polling place  | Disabled<br>Access | Total<br>Electorate | Postal<br>Voters | Voters<br>in<br>person | (Acting) Returning Officer<br>Representation   |
| <b>CO</b><br>Chatburn                                   | Chatburr           | 1        | Chatburn Village Hall,<br>Downham Road, Chatburn<br>BB7 4AU.       | Yes                | 872                 | 88               | 784                    | The Methodist Chapel has been used<br>previously and which is in a better<br>location as it is set back from the main<br>road. |
| <b>CP1</b><br>Downham                                   | Downhai            | n        | Downham Village Hall,<br>Pendle Road, Downham,<br>BB7 4BR          | Yes                | 102                 | 12               | 98                     | No comment   |
| <b>CP2</b><br>Twiston                                   | Twiston            |          | Downham Village Hall,<br>Pendle Road, Downham,<br>BB7 4BR          | Yes                | 60                  | 13               | 49                     | No comment   |
| CU1<br>Mearley  | Worston<br>Mearley | &        | Worston Mission Rooms,<br>West Lane, Worston,<br>Clitheroe BB7 1AQ | No                 | 14                  | 1                | 13                     | No comment   |
| CU2<br>Worston  | Worston<br>Mearley | &        | Worston Mission Rooms,<br>West Lane, Worston,<br>Clitheroe BB7 1AQ | No                 | 72                  | 5                | 67                     | No comment   |

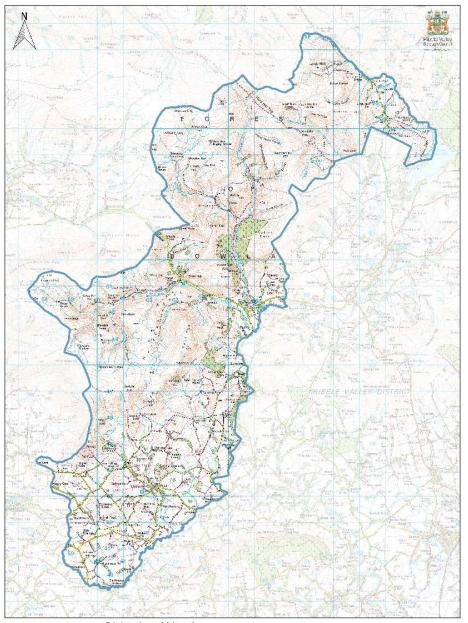


Scale: 1:24,795 Date: 27 Apr 2018

Chatburn Ward

Date: 27 Apr 2018 © Grown copyright and database rights 2018 Ordnance Survey 1000156/1. You are permitted to use this data solely to enable you to respond to, or interact with, the organisation that provided you with the data. You are not permitted to copy, sub-licence, distribute or set any of this data to third parts in any form.

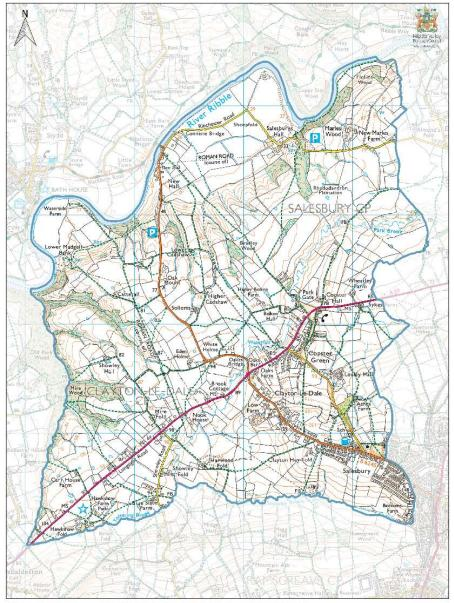
| Ward                      | Chipping     |                                   |         |            |        |        |                 |         |  |
|---------------------------|--------------|-----------------------------------|---------|------------|--------|--------|-----------------|---------|--|
| Parliamentary             | Ribble Valle | ey County Constituence            | ÿ       |            |        |        |                 |         |  |
| Constituency pre -        |              |                                   |         |            |        |        |                 |         |  |
| boundary review           |              |                                   |         |            |        |        |                 |         |  |
| Future Parliamentary      | Ribble Valle | Ribble Valley County Constituency |         |            |        |        |                 |         |  |
| Constituency              |              |                                   |         |            |        | 1      | 1               |         |  |
| Polling District, letters | Parish       | Polling place                     | Disable | Total      | Postal | Voters |                 | Officer |  |
| and name 1 December       |              |                                   | d       | Electorate | Voters | in     | Representations |         |  |
| 2023                      |              |                                   | Access  |            |        | person |                 |         |  |
| CM1                       | Bowland      | Chipping & District               | Yes     | 55         | 9      | 46     |                 |         |  |
| Bowland                   | Ward,        | Memorial Hall                     |         |            |        |        | No comment      |         |  |
|                           | Bowland      | Garstang Road,                    |         |            |        |        |                 |         |  |
|                           | with         | Chipping PR3 2QH                  |         |            |        |        |                 |         |  |
|                           | Leagram      |                                   |         |            |        |        |                 |         |  |
| CM2                       | Leagram      | Chipping & District               | Yes     | 81         | 7      | 74     | No comment      |         |  |
| Leagram                   | Ward,        | Memorial Hall                     |         |            |        |        |                 |         |  |
|                           | Bowland      | Garstang Road,                    |         |            |        |        |                 |         |  |
|                           | with         | Chipping PR3 2QH                  |         |            |        |        |                 |         |  |
|                           | Leagram      |                                   |         |            |        |        |                 |         |  |
| CM3                       | Chipping     | Chipping & District               | Yes     | 905        | 101    | 804    | No comment      |         |  |
| Chipping                  |              | Memorial Hall                     |         |            |        |        |                 |         |  |
|                           |              | Garstang Road,                    |         |            |        |        |                 |         |  |
|                           | <u> </u>     | Chipping PR3 2QH                  | N/      | 404        | 10     | 400    |                 |         |  |
| SG                        | Bowland      | Dunsop Bridge                     | Yes     | 121        | 12     | 109    | No comment      |         |  |
| Bowland Forest Higher     | Forest       | Village Hall,                     |         |            |        |        |                 |         |  |
| Division                  | Higher       | Trough Road,                      |         |            |        |        |                 |         |  |
|                           | Division     | Dunsop Bridge                     |         |            |        |        |                 |         |  |
|                           |              | BB7 3BG                           |         |            |        |        |                 |         |  |



 Scale:
 1:60,183
 Chipping Ward

 Date:
 27 Apr 2018
 © Own copyrigit and database rights 2018 Ordnance Screey 10001941. You are permitted to use this data solely to enable you to respond to, or interact with, the organisation that provided you with the data. You are not permitted to copy, sub-licence, distribute on sell any of this data to third parties in any form.

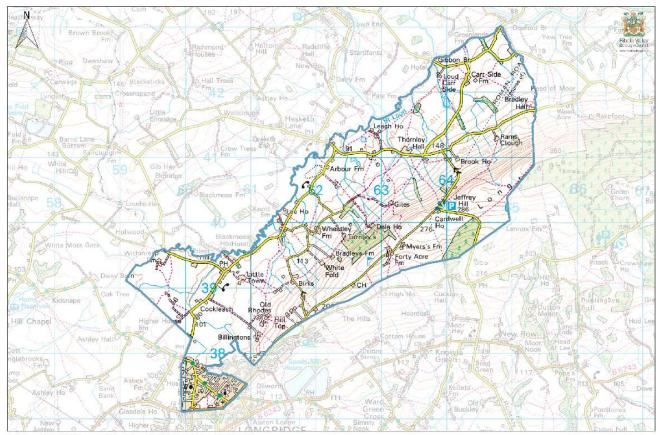
| Ward                         | Clayton Le          | Dale & Salesbury   |         |            |        |        |                    |         |  |
|------------------------------|---------------------|--|---------|------------|--------|--------|--------------------|---------|--|
| Parliamentary                | Ribble Valle        | y County Constituen  | су      |            |        |        |                    |         |  |
| Constituency pre -           |                     |  |         |            |        |        |                    |         |  |
| boundary review              |                     |  |         |            |        |        |                    |         |  |
| Future Parliamentary         | Ribble Valle        | Ribble Valley County Constituency  |         |            |        |        |                    |         |  |
| Constituency                 |                     |  |         |            |        | 1      |                    |         |  |
| Polling District, letters    | Parish              | Polling place  | Disable | Total      | Postal | Voters | (Acting) Returning | Officer |  |
| and name 1 December          |                     |  | d       | Electorate | Voters | in     | Representations    |         |  |
| 2023                         |                     |  | Access  |            |        | person |                    |         |  |
| <b>DH</b><br>Clayton-Le Dale | Clayton-<br>Le-Dale | Salesbury<br>Memorial Hall,<br>Ribchester Road<br>Clayton-Le-Dale<br>BB1 9HT | Yes     | 1043       | 136    | 907    | No comment         |         |  |
| <b>DI</b><br>Salesbury       | Salesbury           | Salesbury<br>Memorial Hall,<br>Ribchester Road<br>Clayton-Le-Dale<br>BB1 9HT | Yes     | 334        | 45     | 289    | No comment         |         |  |



 Scale:
 1:14,068
 Clayton-le-Dale & Salesbury Ward

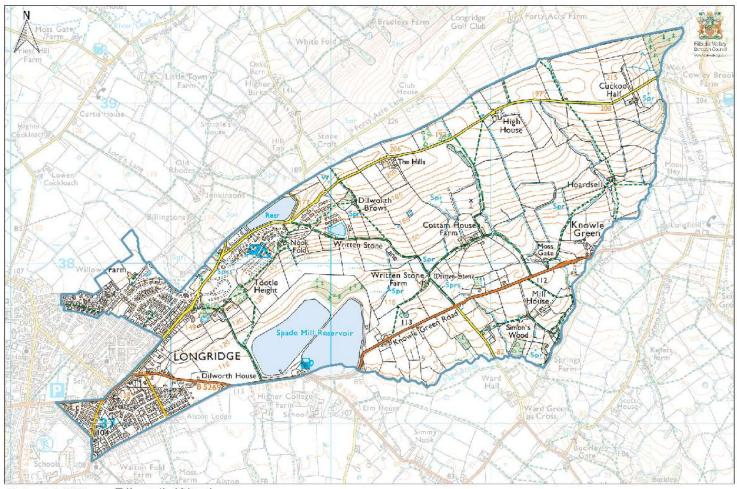
 Date:
 27 Apr 2018
 © Oxwr copyright and database rights 20:9 Ordnance 5. new 100:3641. You are permitted to copy, sub-licence, distribute or sell any of this data to trurd patters in any firm.

| Ward   | Derby & The                                    | ornley   |                        |                     |                  |                        |                                       |         |  |
|--|--|--|------------------------|---------------------|------------------|------------------------|---------------------------------------|---------|--|
| Parliamentary<br>Constituency pre -<br>boundary review<br>Future Parliamentary |  | Tibble Valley County Constituency  |                        |                     |                  |                        |                                       |         |  |
| Constituency   |  |  | <i>y</i>               |                     |                  |                        |                                       |         |  |
| Polling District, letters<br>and name 1 December<br>2023                       | Parish   | Polling place  | Disable<br>d<br>Access | Total<br>Electorate | Postal<br>Voters | Voters<br>in<br>person | (Acting) Returning<br>Representations | Officer |  |
| CH2<br>Derby   | Derby<br>Ward,<br>Longridge<br>Town<br>Council | Longridge Civic<br>Hall, Calder<br>Avenue,<br>Longridge Preston<br>PR3 3HJ     | Yes                    | 2253                | 227              | 2026                   | No comment                            |         |  |
| <b>CN</b><br>Thornley  | Thornley<br>with<br>Wheatley                   | Ferraris Country<br>House, Chipping<br>Lane, Thornley,<br>Longridge PR3<br>2TB | Yes                    | 273                 | 42               | 231                    | No comment                            |         |  |



Scale: 1:24,126 Derby & Thornley Ward
Date: 27 Apr 2018 © Grown copyright and datases rights 2015 Onlineres 5. reg 100015611. You are permitted to use this data solely to enable you to respond to, or interact with, the organisation that, provided you with the data. You are not permitted to copy, subfactor enables you to respond to, or interact with, the organisation that, provided you with the data. You are not permitted to copy.

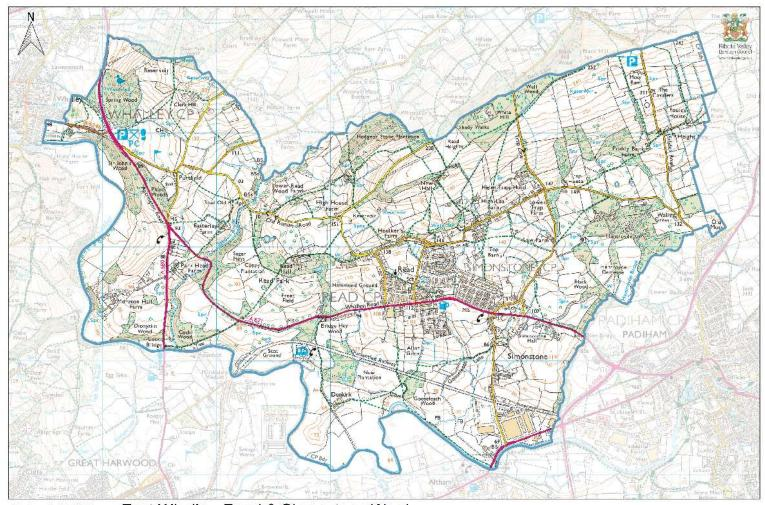
| Ward                | Dilworth     |                    |        |           |        |       |                    |         |
|---------------------|--------------|--------------------|--------|-----------|--------|-------|--------------------|---------|
| Parliamentary       | Ribble Valle | ey County Constitu | lency  |           |        |       |                    |         |
| Constituency pre -  |              |                    |        |           |        |       |                    |         |
| boundary review     |              |                    |        |           |        |       |                    |         |
| Future              | Ribble Valle | ey County Constitu | lency  |           |        |       |                    |         |
| Parliamentary       |              |                    |        |           |        |       |                    |         |
| Constituency        |              |                    |        |           |        |       |                    |         |
| Polling District,   | Parish       | Polling place      | Disabl | Total     | Postal | Voter | (Acting) Returning | Officer |
| letters, and name 1 |              |                    | ed     | Electorat | Voters | s in  | Representations    |         |
| December 2023       |              |                    | Acces  | е         |        | perso |                    |         |
|                     |              |                    | S      |           |        | n     |                    |         |
| CH1                 | Dilworth     | Longridge Civic    | Yes    | 2283      | 263    | 2020  | No comment         |         |
| Dilworth            | Ward,        | Hall, 1 Calder     |        |           |        |       |                    |         |
|                     | Longridge    | Avenue,            |        |           |        |       |                    |         |
|                     | Town         | Longridge          |        |           |        |       |                    |         |
|                     | Council      | Preston PR3        |        |           |        |       |                    |         |
|                     |              | 3HJ                |        |           |        |       |                    |         |



Scale: 1:11,091 Dilworth Ward Date: 27 Apr 2018 © Crown copyrig-L and diabase rights 2018 Ordnance S. wey 1000:85/11. You are permitte

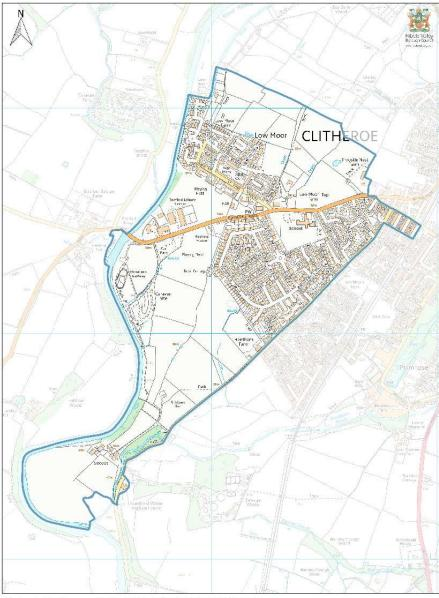
Date: 27 Apr 2018 © Grown copyright and database rights 2019 Ordnance Survey 100035511. You are permitted to use this data solely to enable you to respond to, or interact with, the organisation that, provided you with the data. You are not permitted to copy, sub-ficence, distribute or set any of this data to third parties in any form.

| Ward   | East Whalley,                    | Read & Simonstone   |                        |                     |                  |                        |                                       |         |  |  |
|--|----------------------------------|---|------------------------|---------------------|------------------|------------------------|---------------------------------------|---------|--|--|
| Parliamentary<br>Constituency pre -<br>boundary review   | Ribble Valley C                  | ibble Valley County Constituency                                      |                        |                     |                  |                        |                                       |         |  |  |
| Future Parliamentary<br>Constituency                     | Pendle and Cli                   | Pendle and Clitheroe County Constituency                              |                        |                     |                  |                        |                                       |         |  |  |
| Polling District, letters<br>and name 1 December<br>2023 | Parish                           | Polling place   | Disable<br>d<br>Access | Total<br>Electorate | Postal<br>Voters | Voters<br>in<br>person | (Acting) Returning<br>Representations | Officer |  |  |
| CI<br>Read   | Read                             | Read &<br>Simonstone Village<br>Hall, East View,<br>Read BB12 7HR     | Yes                    | 1124                | 109              | 1015                   | No comment                            |         |  |  |
| CV2<br>East Whalley                                      | East Whalley<br>Ward,<br>Whalley | Read &<br>Simonstone Village<br>Hall, East View,<br>Read BB12 7HR     | Yes                    | 76                  | 10               | 66                     | No comment                            |         |  |  |
| <b>CY</b><br>Simonstone                                  | Simonstone                       | Old C of E School,<br>School Lane,<br>Simonstone,<br>Burnley BB12 7PS | Yes                    | 981                 | 133              | 848                    | No comment                            |         |  |  |



Scale: 1:16,051 East Whalley, Read & Simonstone Ward
Date: 27 Apr 2018 © Grown copyright and database rights 2016 Ordnance Survey 1000:56/1. You are permitted to use this data solely to enable you to respond to, or interact with, the organisation that provided you with the data. You are not permitted to copy, subject, distribute or set any of this data to third partics in any form.

| Ward                      | Edisford and | d Low Moor         |              |            |        |        |                 |         |  |
|---------------------------|--------------|--------------------|--------------|------------|--------|--------|-----------------|---------|--|
| Parliamentary             | Ribble Valle | y County Constitue | ency         |            |        |        |                 |         |  |
| Constituency pre -        |              |                    |              |            |        |        |                 |         |  |
| boundary review           |              |                    |              |            |        |        |                 |         |  |
| Future Parliamentary      | Pendle and   | Clitheroe County C | Constituency |            |        |        |                 |         |  |
| Constituency              |              |                    |              |            |        |        |                 |         |  |
| Polling District, letters | Parish       | Polling place      | Disabled     | Total      | Postal | Voters | 1 07 0          | Officer |  |
| and name 1 December       |              |                    | Access       | Electorate | Voters | in     | Representations |         |  |
| 2023                      |              |                    |              |            |        | person |                 |         |  |
| CA                        | Edisford     | Henthorn           | Yes          | 1934       | 182    | 1752   | No comment      |         |  |
| Edisford                  | and Low      |                    |              |            |        |        |                 |         |  |
|                           | Moor         | Centre, Hazel      |              |            |        |        |                 |         |  |
|                           | Ward,        | Grove, Clitheroe   |              |            |        |        |                 |         |  |
|                           | Clitheroe    | BB7 2PY            |              |            |        |        |                 |         |  |
|                           | Town         |                    |              |            |        |        |                 |         |  |
|                           | Council      |                    |              |            |        |        |                 |         |  |
| СВ                        | Edisford     | St Ann's Court     | Yes          | 848        | 106    | 742    | No comment      |         |  |
| Low Moor                  | and Low      | Low Moor,          |              |            |        |        |                 |         |  |
|                           | Moor         | Clitheroe BB7      |              |            |        |        |                 |         |  |
|                           | Ward,        | 2NW                |              |            |        |        |                 |         |  |
|                           | Clitheroe    |                    |              |            |        |        |                 |         |  |
|                           | Town         |                    |              |            |        |        |                 |         |  |
|                           | Council      |                    |              |            |        |        |                 |         |  |

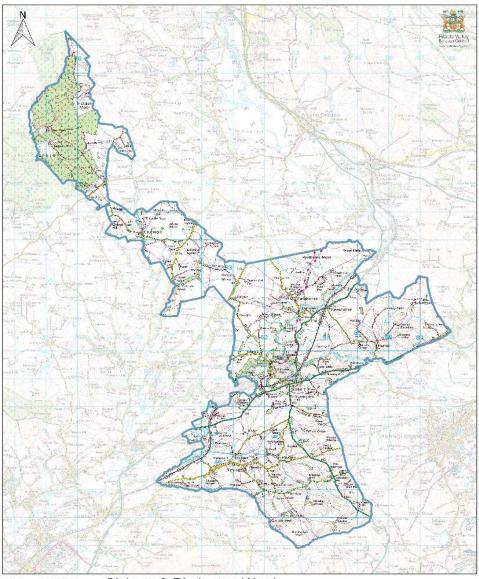


 Scale:
 1:6,749
 Edisford & Low Moor Ward

 Date:
 27 Apr 2018
 © Orwn copying 't and database rights 2018 Ordnance S. rwy 1000:0411. You are permitted to use t's data solely to erabe you to resord to, o' interact with, the organisation that provided you with the data. You are not per mitted to copy, sub-licence, demonster, or sell any of this data to trid pathes in any firm.

| Ward  | Gisburn & Rir  | nington   |                        |                     |                  |                        |                                       |         |  |  |
|---|--|---|------------------------|---------------------|------------------|------------------------|---------------------------------------|---------|--|--|
| Parliamentary<br>Constituency pre -<br>boundary review    | Ribble Valley  | ibble Valley County Constituency  |                        |                     |                  |                        |                                       |         |  |  |
| Future Parliamentary<br>Constituency                      | Ribble Valley  | Ribble Valley County Constituency   |                        |                     |                  |                        |                                       |         |  |  |
| Polling District, letters<br>and names 1 December<br>2023 | Parish   | Polling place   | Disable<br>d<br>Access | Total<br>Electorate | Postal<br>Voters | Voters<br>in<br>person | (Acting) Returning<br>Representations | Officer |  |  |
| <b>SE</b><br>Gisburn Forest                               | Bolton By<br>Bowland,<br>Gisburn<br>Forest and<br>Sawley | Tosside<br>Community Hall,<br>Tosside, Skipton<br>BD23 4SQ                          | Yes                    | 113                 | 14               | 99                     | No comment                            |         |  |  |
| <b>SK1</b><br>Gisburn                                     | Gisburn  | Gisburn Festival<br>Hall, Bentlea<br>Road, Gisburn,<br>Clitheroe BB7 4ET            | Yes                    | 450                 | 44               | 406                    | No comment                            |         |  |  |
| SK2<br>Horton   | Horton   | Gisburn Festival<br>Hall, Bentlea<br>Road, Gisburn,<br>Clitheroe BB7 4ET            | Yes                    | 91                  | 13               | 78                     | No comment                            |         |  |  |
| <b>SL1</b><br>Middop                                      | Middop<br>Ward,<br>Rimington &<br>Middop                 | Rimington<br>Memorial Institute,<br>Stopper Lane,<br>Rimington<br>Clitheroe BB7 4DU | Yes                    | 40                  | 7                | 33                     | No comment                            |         |  |  |
| SL2<br>Rimington  | Rimington<br>Ward,<br>Rimington &                        | Rimington<br>Memorial Institute,<br>Stopper Lane,                                   | Yes                    | 346                 | 44               | 302                    | No comment                            |         |  |  |

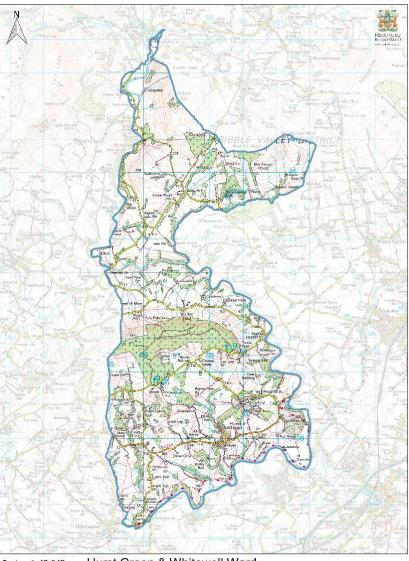
|                         | Middop                        | Rimington<br>Clitheroe BB7 4DU  |    |    |    |    |   |
|-------------------------|-------------------------------|---|----|----|----|----|---|
| <b>SM1</b><br>Newsholme | Newsholme<br>and<br>Paythorne | Paythorne<br>Methodist Chapel,<br>Kiln Lane,<br>Paythorne,<br>Clitheroe BB7 4JD | No | 35 | 1  | 34 | The building entrance has a small step which cannot be overcome with a ramp. Due to the location however, there is no other viable alternative. |
| SM2<br>Paythorne        | Newsholme<br>and<br>Paythorne | Paythorne<br>Methodist Chapel,<br>Kiln Lane,<br>Paythorne,<br>Clitheroe BB7 4J  | No | 71 | 10 | 61 | The building entrance has a small step which cannot be overcome with a ramp. Due to the location however, there is no other viable alternative. |



 Scale:
 1:52,803
 Gisburn & Rimington Ward

 Date:
 27 Apr 2018
 © Over copylg 1 and database rights 2018 Ordinance S., vey 1000:9841. You are permitted to use this data solely to a table you to rescord to, or interact with the organization that provided you with the data. You are not permitted to copy, sub-licence, distribution or sell any of this data to third patters in any form.

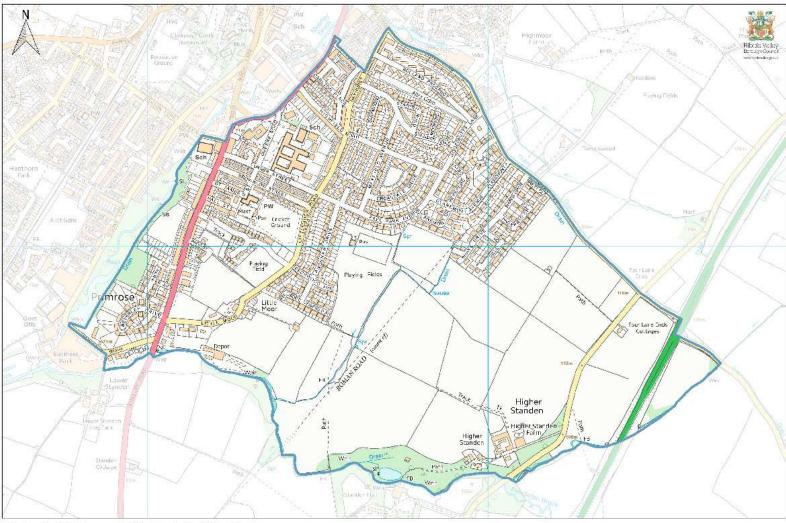
| Ward   | Hurst Greer  | Hurst Green & Whitewell   |                        |                     |                  |                        |  |  |  |  |  |  |
|--|--|---|------------------------|---------------------|------------------|------------------------|--|--|--|--|--|--|
| Parliamentary<br>Constituency pre -<br>boundary review   | Ribble Valle   | Ribble Valley County Constituency   |                        |                     |                  |                        |  |  |  |  |  |  |
| Future Parliamentary<br>Constituency                     | Ribble Valle   | Ribble Valley County Constituency   |                        |                     |                  |                        |  |  |  |  |  |  |
| Polling District, letters<br>and name 1 December<br>2023 | Parish   | Polling place   | Disable<br>d<br>Access | Total<br>Electorate | Postal<br>Voters | Voters<br>in<br>person | (Acting) Returning Officer<br>Representations  |  |  |  |  |  |
| CK<br>Hurst Green/Stonyhurst                             | Hurst<br>Green &<br>Stonyhurst<br>Ward,<br>Aigton,<br>Bailey &<br>Chaigley | , ,   | Yes                    | 578                 | 68               | 510                    | No comment   |  |  |  |  |  |
| <b>CL</b><br>Chaigley                                    | Chaigley<br>Ward,<br>Aigton<br>Bailey &<br>Chaigley                        | Bashall Eaves<br>Village Hall,<br>Clitheroe Road,<br>Bashall Eaves BB7<br>3DA | Yes                    | 169                 | 23               | 146                    | No comment   |  |  |  |  |  |
| <b>CW</b><br>Dutton                                      | Dutton   | Dutton Hall,<br>Gallows Lane,<br>Dutton PR3 3XX                               | No                     | 161                 | 21               | 140                    | The building is not accessible<br>due to shallow steps at the<br>entrance. This can be overcome<br>by the provision of a ramp. |  |  |  |  |  |
| <b>SH</b><br>Bowland Forest Lower<br>Division            | Bowland<br>Forest<br>Lower<br>Division                                     | Whitewell Social<br>Club, Forest of<br>Bowland Clitheroe<br>BB7 3AT           | Yes                    | 124                 | 10               | 114                    | No comment   |  |  |  |  |  |



 Scale:
 1:42,643
 Hurst Green & Whitewell Ward

 Date:
 27 Apr 2018
 © Oxan copying 1 and database rights 2019 Ordinance Scioley (2000/S941, You are permitted to use tris data solely to a table you to reasond to, or interact with the data to trid pathes in any firm.

| Ward                      | Littlemoor   | Littlemoor                               |         |            |        |        |            |           |         |  |  |
|---------------------------|--------------|--|---------|------------|--------|--------|------------|-----------|---------|--|--|
| Parliamentary             | Ribble Valle | Ribble Valley County Constituency        |         |            |        |        |            |           |         |  |  |
| Constituency pre -        |              |  |         |            |        |        |            |           |         |  |  |
| boundary review           |              |  |         |            |        |        |            |           |         |  |  |
| Future Parliamentary      | Pendle and   | Pendle and Clitheroe County Constituency |         |            |        |        |            |           |         |  |  |
| Constituency              |              |  |         |            |        |        |            |           |         |  |  |
| Polling District, letters | Parish       | Polling place                            | Disable | Total      | Postal | Voters | (Acting)   | Returning | Officer |  |  |
| and name 1 December       |              |  | d       | Electorate | Voters | in     | Representa | ations    |         |  |  |
| 2023                      |              |  | Access  |            |        | person |            |           |         |  |  |
| CE                        | Littlemoor   | St James's                               | Yes     | 2671       | 300    | 2371   | No comme   | nt        |         |  |  |
| Littlemoor                | Ward,        | Church, St                               |         |            |        |        |            |           |         |  |  |
|                           | Clitheroe    | James's Street,                          |         |            |        |        |            |           |         |  |  |
|                           | Town         | Clitheroe BB7 1HH                        |         |            |        |        |            |           |         |  |  |
|                           | Council      |  |         |            |        |        |            |           |         |  |  |

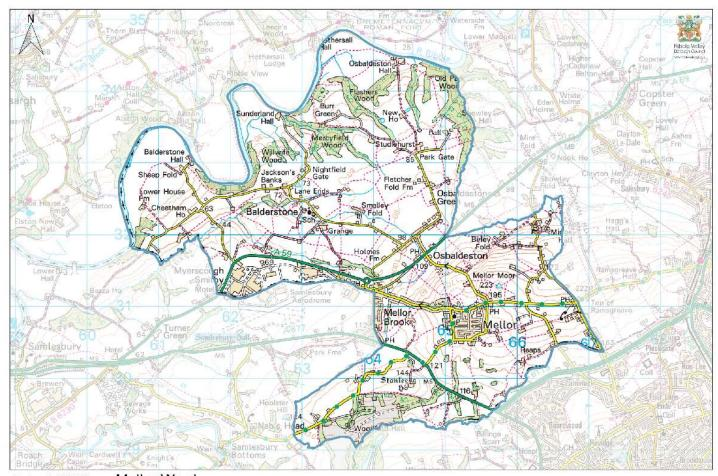


Scale: 1:5,605

Littlemoor Ward

Date: 27 Apr 2018 © Grown copyright and database rights 2018 Ordnance Survey 1000169/11. You are permitted to use this data solely to enable you to respond to, or interact with, the organisation that, provided you with the data. You are not permitted to copy, sub-licence, distribute or set any of this data to third parties in any form.

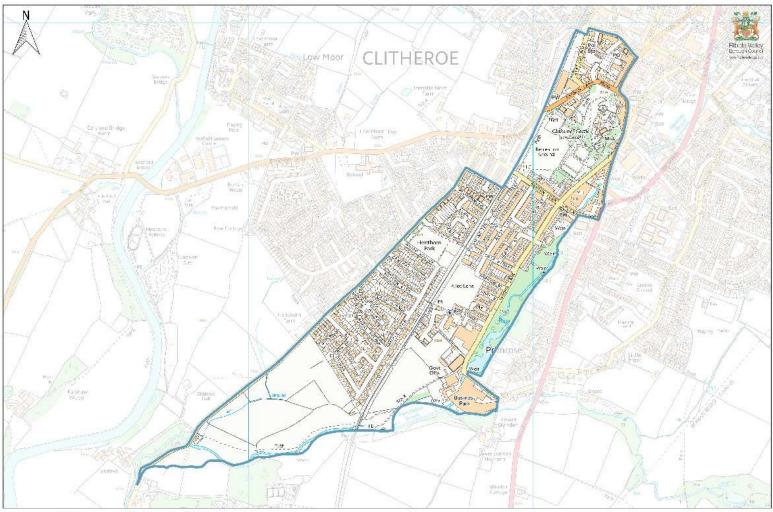
| Ward   | Mellor                            | Mellor  |                        |                     |                  |                        |   |  |  |  |  |  |
|--|-----------------------------------|---|------------------------|---------------------|------------------|------------------------|---|--|--|--|--|--|
| Parliamentary<br>Constituency pre -<br>boundary review   | Ribble Valley County Constituency |   |                        |                     |                  |                        |   |  |  |  |  |  |
| Future Parliamentary<br>Constituency                     | Ribble Valley (                   | Ribble Valley County Constituency   |                        |                     |                  |                        |   |  |  |  |  |  |
| Polling District, letters<br>and name 1 December<br>2023 | Parish                            | Polling place   | Disable<br>d<br>Access | Total<br>Electorate | Postal<br>Voters | Voters<br>in<br>person | (Acting) Returning Officer<br>Representations |  |  |  |  |  |
| <b>DA</b><br>Balderstone                                 | Balderstone                       | Mellor Brook<br>Community<br>Centre, Whalley<br>Road<br>Mellor Brook BB2<br>7PS | Yes                    | 320                 | 58               | 262                    | No comment                                    |  |  |  |  |  |
| <b>DB</b><br>Mellor                                      | Mellor                            | Mellor Village Hall<br>Mellor Lane, Mellor<br>BB2 7EW                           | Yes                    | 1828                | 305              | 1523                   | No comment                                    |  |  |  |  |  |
| <b>DC</b><br>Osbaldeston                                 | Osbaldeston                       | St Mary's Church,<br>Longsight Road,<br>Osbaldeston                             | Yes                    | 141                 | 20               | 121                    | No comment                                    |  |  |  |  |  |



 Scale:
 1:23,839
 Mellor Ward

 Date:
 27 Apr 2018
 © Crown copyright and database rights 2018 Ordnance Survey 1000:8541. You are permitted to use this data solely to enable you to respond to, or interact with, the organisation that, provided you with the data. You are not permitted to copy.

| Ward   | Primrose  | Primrose   |                        |                     |                  |                        |                         |                   |         |  |  |  |
|--|---|--|------------------------|---------------------|------------------|------------------------|-------------------------|-------------------|---------|--|--|--|
| Parliamentary<br>Constituency pre -<br>boundary review   | Ribble Valley                                     | Ribble Valley County Constituency  |                        |                     |                  |                        |                         |                   |         |  |  |  |
| Future Parliamentary<br>Constituency                     | Pendle and (                                      | Pendle and Clitheroe County Constituency   |                        |                     |                  |                        |                         |                   |         |  |  |  |
| Polling District, letters<br>and name 1 December<br>2023 | Parish  | Polling place  | Disable<br>d<br>Access | Total<br>Electorate | Postal<br>Voters | Voters<br>in<br>person | (Acting)<br>Representat | Returning<br>ions | Officer |  |  |  |
| <b>CF</b><br>Primrose                                    | Primrose<br>Ward,<br>Clitheroe<br>Town<br>Council | Clitheroe<br>Community<br>Church,<br>Millthorne<br>Avenue,<br>Clitheroe BB7<br>2LE | Yes                    | 2599                | 230              | 2369                   | No commen               | t                 |         |  |  |  |

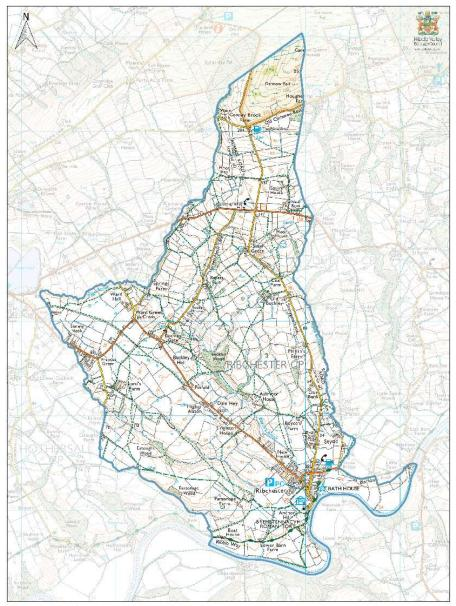


Scale: 1:6,564

**Primrose Ward** 

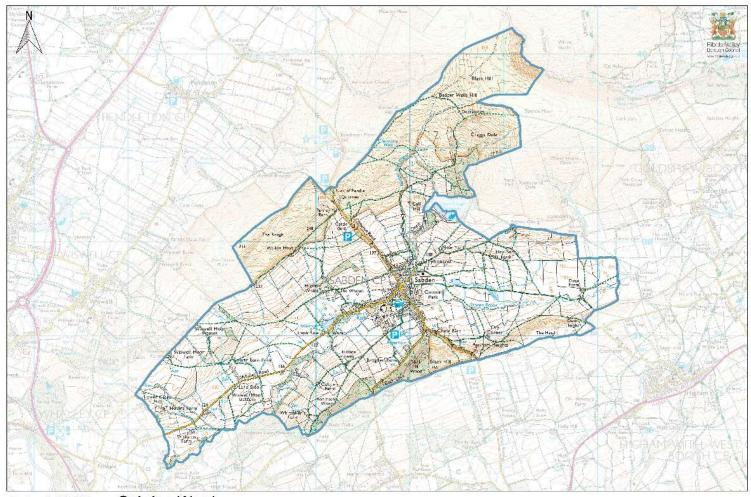
Date: 27 Apr 2018 © Grown copyright and database rights 2018 Ordnance Scrovey 100018541. You are permitted to use this data subly to enable you to respond to, or interact with, the organisation that provided yea with the data. You are not permitted to copy, sub-ficence, distribute or set any of this data to third parts in any form.

| Ward   | Ribchester   |  |                    |                     |                  |                        |                                      |            |  |  |  |
|--|--------------|--|--------------------|---------------------|------------------|------------------------|--------------------------------------|------------|--|--|--|
| Parliamentary<br>Constituency pre -<br>boundary review   | Ribble Valle | Ribble Valley County Constituency  |                    |                     |                  |                        |                                      |            |  |  |  |
| Future Parliamentary<br>Constituency                     | Ribble Valle | Ribble Valley County Constituency  |                    |                     |                  |                        |                                      |            |  |  |  |
| Polling District, letters<br>and name 1 December<br>2023 | Parish       | Polling place  | Disabled<br>Access | Total<br>Electorate | Postal<br>Voters | Voters<br>in<br>person | (Acting) Returnir<br>Representations | ng Officer |  |  |  |
| CX2<br>Ribchester  | Ribchester   | Ribchester Sports<br>& Social Club,<br>Church Street,<br>Ribchester PR3<br>3YE | Yes                | 1192                | 134              | 1058                   | No comment                           |            |  |  |  |





| Ward   | Sabden       | Sabden  |                        |                     |                  |                        |                                  |   |         |
|--|--------------|---|------------------------|---------------------|------------------|------------------------|----------------------------------|---|---------|
| Parliamentary<br>Constituency pre -<br>boundary review   | Ribble Valle | ibble Valley County Constituency                                  |                        |                     |                  |                        |                                  |   |         |
| Future Parliamentary<br>Constituency                     | Pendle and   | Pendle and Clitheroe County Constituency                          |                        |                     |                  |                        |                                  |   |         |
| Polling District, letters<br>and name 1 December<br>2023 | Parish       | Polling place   | Disable<br>d<br>Access | Total<br>Electorate | Postal<br>Voters | Voters<br>in<br>person | (Acting) Retu<br>Representations | 0 | Officer |
| <b>CJ</b><br>Sabden                                      | Sabden       | St Mary's<br>Parochial Hall<br>49 Whalley Road,<br>Sabden BB7 9DZ | Yes                    | 1237                | 108              | 1129                   | No comment                       |   |         |

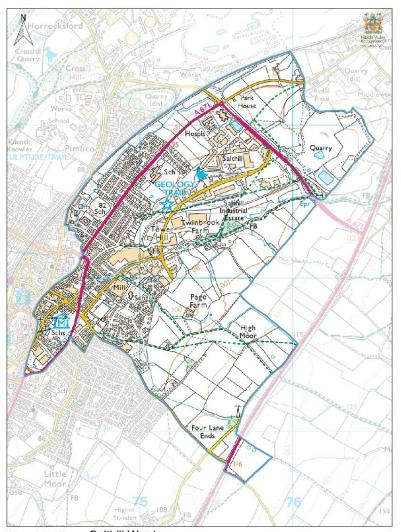


Scale: 1:19,182

Sabden Ward

Date: 27 Apr 2018 © Grown copyright and database rights 2018 Ordinance Survey 100018641. You are permitted to use this data solely to enable you to respond to, or interact with, the organisation that, provided you with the data. You are not permitted to copy, sub-licence, distribute or sol any of this data to third parties in any form.

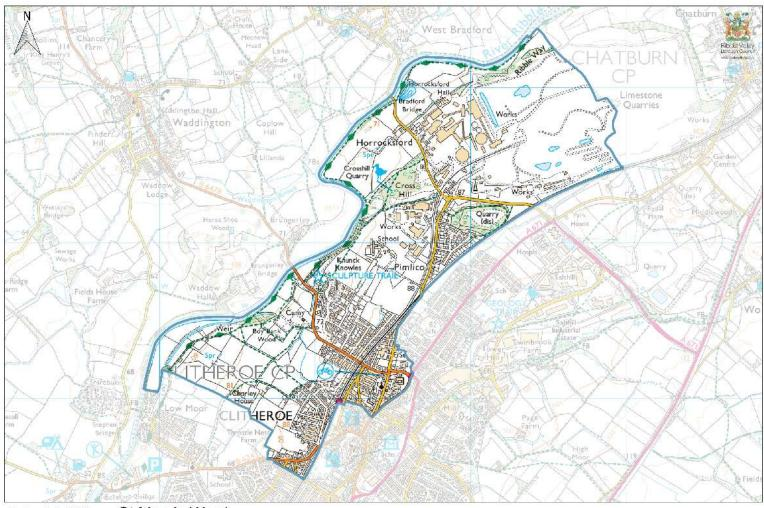
| Ward   | Salthill   | Salthill  |                    |                     |                  |                        |   |  |  |
|--|--|---|--------------------|---------------------|------------------|------------------------|---|--|--|
| Parliamentary<br>Constituency pre -<br>boundary review   | Ribble Valle                                       | Ribble Valley County Constituency   |                    |                     |                  |                        |   |  |  |
| Future Parliamentary<br>Constituency                     | Pendle and   | Pendle and Clitheroe County Constituency                                  |                    |                     |                  |                        |   |  |  |
| Polling District, letters<br>and name 1 December<br>2023 | Parish   | Polling place   | Disabled<br>Access | Total<br>Electorate | Postal<br>Voters | Voters<br>in<br>person | (Acting) Returning Offic<br>Representations |  |  |
| <b>CD</b><br>Salthill                                    | Clitheroe<br>Town<br>Council –<br>Salthill<br>Ward | Clitheroe<br>Football Club,<br>Shawbridge<br>Street, Clitheroe<br>BB7 1NA | Yes                | 2607                | 346              | 2261                   | No comment                                  |  |  |



 
 Scale:
 1:8,729
 Salthill Ward

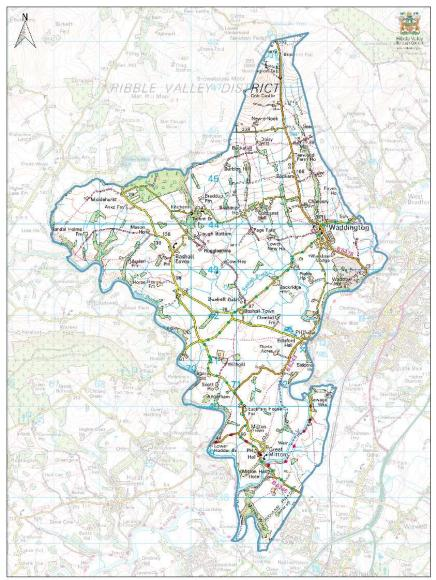
 Date:
 27 Apr 2018
 © Own opping't and dealase rights 2018 Ontaineds 5, way 10003641. You are permitted to use 1's data solely to a top you to rescord to, or interact with the providence with the providency with the fatts. To, use not permitted to renge, an-homen, demouse or reliany of the data to trut parties in any first.

| Ward   | St. Mary's   | St. Mary's  |                    |                     |                  |                        |                         |                    |         |
|--|--|---|--------------------|---------------------|------------------|------------------------|-------------------------|--------------------|---------|
| Parliamentary<br>Constituency pre -<br>boundary review | Ribble Valle                                       | ibble Valley County Constituency  |                    |                     |                  |                        |                         |                    |         |
| Future Parliamentary<br>Constituency                   | Pendle and   | endle and Clitheroe County Constituency                                 |                    |                     |                  |                        |                         |                    |         |
| Polling District, letters and name 1 December 2023     | Parish   | Polling place   | Disabled<br>Access | Total<br>Electorate | Postal<br>Voters | Voters<br>in<br>person | (Acting)<br>Representat | Returning<br>tions | Officer |
| CC<br>St Mary's  | St Mary's<br>Ward,<br>Clitheroe<br>Town<br>Council | St Mary<br>Magdalen's<br>Church, Church<br>Street, Clitheroe<br>BB7 2DD | Yes                | 2525                | 397              | 2128                   | No comme                | nt                 |         |



Scale: 1:11,853 St Mary's Ward Date: 27 Apr 2018 © Crown opprigi-L and dolutious rights 2018 Ordnance 5, wey 1000:5641. You are permitted to use this data solely to enable you is respond to, or interact with, the organisation that, provided you with the data. You are not permitted to copy, sub-interact, with the organisation that, provided you with the data. You are not permitted to copy.

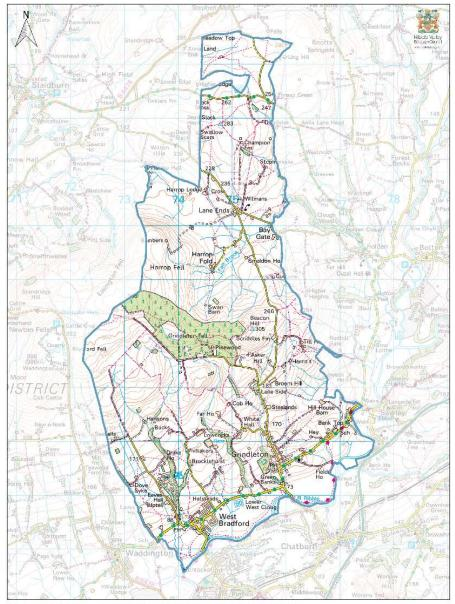
| Ward   | Waddington, E  | Waddington, Bashall Eaves and Mitton  |                    |                     |                  |                        |   |  |  |  |
|--|--|---|--------------------|---------------------|------------------|------------------------|---|--|--|--|
| Parliamentary<br>Constituency pre -<br>boundary review | Ribble Valley  | Ribble Valley County Constituency   |                    |                     |                  |                        |   |  |  |  |
| Future Parliamentary<br>Constituency                   | Ribble Valley  | County Constituency   |                    |                     |                  |                        |   |  |  |  |
| Polling District, letters and<br>name 1 December 2023  | Parish   | Polling place   | Disabled<br>Access | Total<br>Electorate | Postal<br>Voters | Voters<br>in<br>person | (Acting) Returning Officer<br>Representations |  |  |  |
| <b>SC</b><br>Waddington                                | Waddington   | St Helen's Church<br>Edisford Road,<br>Waddington BB7<br>9PH                  | Yes                | 847                 | 106              | 741                    | No comment                                    |  |  |  |
| SA<br>Bashall Eaves                                    | Bashall<br>Eaves Ward,<br>Bashall<br>Eaves &<br>Mitton | Bashall Eaves<br>Village Hall,<br>Clitheroe Road,<br>Bashall Eaves BB7<br>3DA | Yes                | 142                 | 13               | 129                    | No comment                                    |  |  |  |
| CT2<br>Little Mitton                                   | Little Miton<br>Ward,<br>Bashall<br>Eaves &<br>Mitton  | All Hallows Church,<br>Church Lane, Mitton<br>BB7 9PH                         | Yes                | 27                  | 6                | 21                     | No comment                                    |  |  |  |
| <b>SB</b><br>Mitton                                    | Great Mitton<br>Ward,<br>Bashall<br>Eaves &<br>Mitton  | All Hallows Church,<br>Church Lane, Mitton<br>BB7 9PH                         | Yes                | 180                 | 21               | 159                    | No comment                                    |  |  |  |



 Scale:
 1:32,235
 Waddington, Bashall Eaves & Mitton Ward

 Date:
 27 Apr 2018
 © Down copying 't and database rights 20:9 Ordnance S. new 1000:8941. You are permitted to use this data solely to a table you to respond to, or interact with the respensation that provided you with the data. You are not permitted to copy. Scalescop, data of the data to the data to the data so the data solely to a table you to respond to, or interact

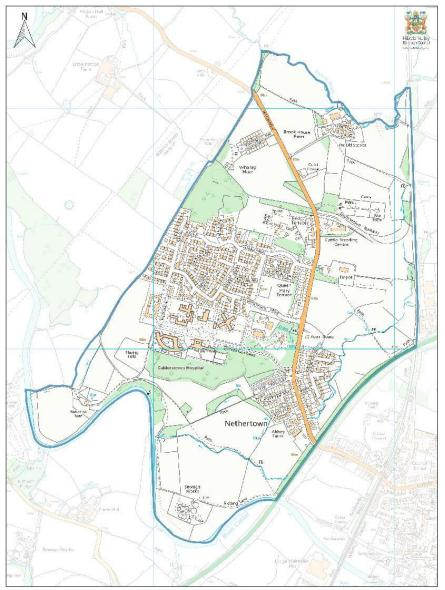
| Ward   | West Bradfo      | West Bradford & Grindleton   |         |            |        |        |                            |  |  |
|--|------------------|--|---------|------------|--------|--------|----------------------------|--|--|
| Parliamentary<br>Constituency pre -<br>boundary review | Ribble Valle     | Ribble Valley County Constituency  |         |            |        |        |                            |  |  |
| Future Parliamentary<br>Constituency                   | Ribble Valle     | y County Constituenc   | зy      |            |        |        |                            |  |  |
| Polling District, letters                              | Parish           | Polling place  | Disable | Total      | Postal | Voters | (Acting) Returning Officer |  |  |
| and name 1 December                                    |                  |  | d       | Electorate | Voters | in     | Representations            |  |  |
| 2023   |                  |  | Access  |            |        | person |                            |  |  |
| <b>SN</b><br>Grindleton 1                              | Grindleton       | Grindleton<br>Pavillion, Sawley<br>Road, Grindleton<br>BB7 4QS                 | Yes     | 527        | 42     | 485    | No comment                 |  |  |
| SP<br>West Bradford                                    | West<br>Bradford | West Bradford<br>Village Hall,<br>Grindleton Road,<br>West Bradford BB7<br>4TE | Yes     | 693        | 66     | 627    | No comment                 |  |  |
| <b>SO</b><br>Grindleton 2                              | Grindleton       | Harrop Chapel,<br>Harrop Fold,<br>Bolton By Bowland<br>BB7 4TN                 | Yes     | 98         | 15     | 83     | No comment                 |  |  |



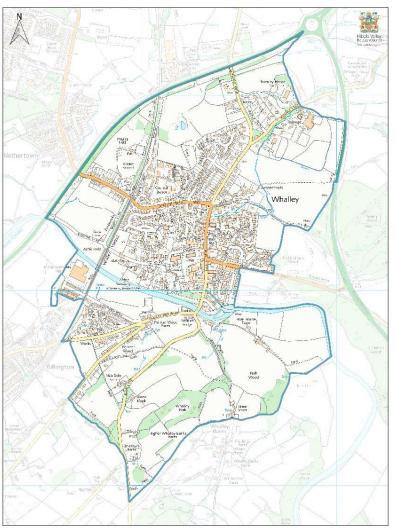
 Scale:
 1:28,501
 West Bradford & Grindleton Ward

 Date:
 27 Apr 2018
 © rown copyrig 1 and database rights 2018 Ordnance 5, new 10003641. You are permitted to use tris data solely to a table you to rescord to, or interact with, the argamentation that provided you with the data. You are not permitted to copy, sub-licence, data solely to a table you to rescord to, or interact

| Ward  | Whalley Neth                   | Whalley Nethertown   |                    |                     |                  |                        |  |  |                 |
|---|--------------------------------|--|--------------------|---------------------|------------------|------------------------|--|--|-----------------|
| Parliamentary<br>Constituency pre -<br>boundary review    | Ribble Valley                  | Ribble Valley County Constituency                                |                    |                     |                  |                        |  |  |                 |
| Future Parliamentary<br>Constituency                      | Ribble Valley                  | Ribble Valley County Constituency                                |                    |                     |                  |                        |  |  |                 |
| Polling District, letters,<br>and name 1 December<br>2023 | Parish                         | Polling place  | Disabled<br>Access | Total<br>Electorate | Postal<br>Voters | Voters<br>in<br>person | (Acting)<br>Representa                                   | Returning<br>ations  | Officer         |
| CV3<br>Whalley Nethertown                                 | Nethertown<br>Ward,<br>Whalley | Whalley Village<br>Hall, Accrington<br>Road, Whalley,<br>BB7 2TD | No                 | 1101                | 137              | 964                    | a station th<br>for the Pen<br>Constituen<br>polling ven | confusing for<br>at also has el<br>dle and Clithe<br>cy. An alterna<br>ue should be<br>for Whalley<br>n. | ections<br>eroe |



| Ward  | Whalley & F   | Whalley & Painter Wood   |                    |                     |                  |                        |  |  |  |  |
|---|---|--|--------------------|---------------------|------------------|------------------------|--|--|--|--|
| Parliamentary<br>Constituency pre -<br>boundary review    | Ribble Valle  | Ribble Valley County Constituency                                |                    |                     |                  |                        |  |  |  |  |
| Future Parliamentary<br>Constituency                      | Pendle & Cl   | endle & Clitheroe County Constituency                            |                    |                     |                  |                        |  |  |  |  |
| Polling District, letters<br>and name, 1 December<br>2023 | Parish  | Polling place  | Disabled<br>Access | Total<br>Electorate | Postal<br>Voters | Voters<br>in<br>person | (Acting) Returning Office<br>Representations |  |  |  |
| CV1<br>Whalley Abbey                                      | Whalley<br>Abbey<br>Ward,<br>Whalley                    | Whalley Village<br>Hall, Accrington<br>Road, Whalley,<br>BB7 9TD | Yes                | 1902                | 194              | 1706                   | No comment                                   |  |  |  |
| <b>DE2</b><br>Painter wood                                | Painter<br>Wood<br>Ward,<br>Billington<br>and<br>Langho | Whalley Village<br>Hall, Accrington<br>Road, Whalley,<br>BB7 9TD | Yes                | 477                 | 45               | 432                    | No comment                                   |  |  |  |

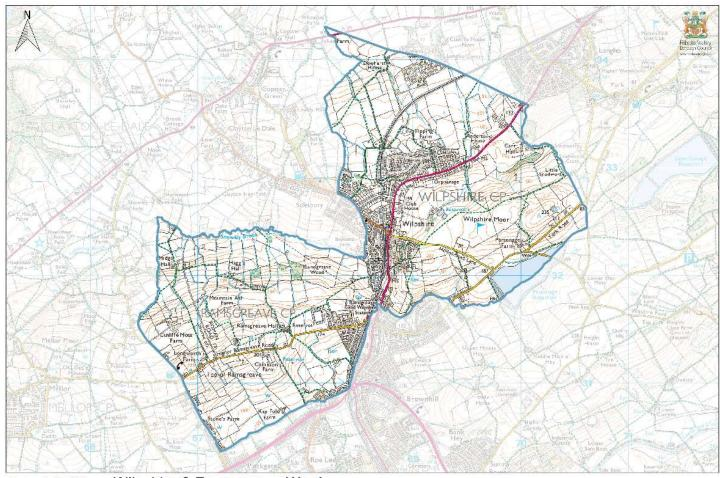


 Scale:
 1:6,842
 Whalley & Painter Wood Ward

 Date:
 27 Apr 2018

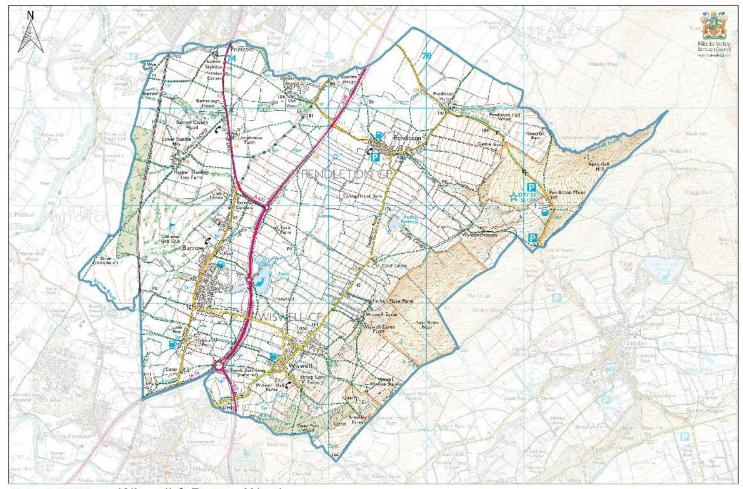
 Cover copylig: and deathere lights 2018 Ordinance S, very 1000:6941. You are permitted to use this data scale to a to e you to respond to o' interact with the data. You are not permitted to roup; sub-licency, detrout or well any of this data to this data to the data. You are not permitted to roup; sub-licency, detrout or well any of this data to the data scale to a fill of this data to the data.

| Ward  | Wilpshire & Ra  | Wilpshire & Ramsgreave  |                        |                     |                  |                        |   |  |  |  |
|---|-----------------|---|------------------------|---------------------|------------------|------------------------|---|--|--|--|
| Parliamentary<br>Constituency pre -<br>boundary review    | Ribble Valley ( | Ribble Valley County Constituency                                       |                        |                     |                  |                        |   |  |  |  |
| Future Parliamentary<br>Constituency                      | Ribble Valley ( | County Constituency   |                        |                     |                  |                        |   |  |  |  |
| Polling District, letters<br>and name, 1<br>December 2023 | Parish          | Polling place   | Disable<br>d<br>Access | Total<br>Electorate | Postal<br>Voters | Voters<br>in<br>person | (Acting) Returning Officer<br>Representations   |  |  |  |
| <b>DJ</b><br>Wilpshire                                    | Wilpshire       | Wilpshire<br>Methodist Church,<br>Ribchester Road,<br>Wilpshire BB1 9HU | Yes                    | 2003                | 281              | 1722                   | No comment  |  |  |  |
| <b>DD</b><br>Ramsgreave                                   | Ramsgreave      | Portakabin,<br>Ramsgreave,<br>Blackburn BB1<br>9BH                      | Yes                    | 595                 | 75               | 520                    | Whilst not ideal, there is no other<br>viable option in the vicinity and<br>the portacabin is due to inclusion<br>of ramp |  |  |  |



Scale: 1:16,106 Wilpshire & Ramsgreave Ward Date: 27 Apr 2018 © Grown copyright and dolabase rights 2018 Ordinance 5, rey 1000156/1. You are permitted to use this data solely to shake solely

| Ward  | Wiswell & E  | arrow   |                        |                     |                  |                        |  |  |  |  |
|---|--------------|---|------------------------|---------------------|------------------|------------------------|--|--|--|--|
| Parliamentary<br>Constituency pre -<br>boundary review    | Ribble Valle | Ribble Valley County Constituency                               |                        |                     |                  |                        |  |  |  |  |
| Future Parliamentary<br>Constituency                      | Pendle & C   | Pendle & Clitheroe County Constituency                          |                        |                     |                  |                        |  |  |  |  |
| Polling District, letters,<br>and name 1 December<br>2023 | Parish       | Polling place   | Disable<br>d<br>Access | Total<br>Electorate | Postal<br>Voters | Voters<br>in<br>person | (Acting) Returning Officer<br>Representations  |  |  |  |
| CS<br>Wiswell   | Wiswell      | Portakabin,<br>Adjacent to<br>Coronation<br>Gardens, Wiswell    | Yes                    | 252                 | 24               | 228                    | Whilst not ideal, there is no other viable option in the vicinity and the portacabin is accessible due to inclusion of ramp. |  |  |  |
| <b>CR</b><br>Pendleton                                    | Pendleton    | Pendleton Village<br>Hall, Main Street,<br>Pendleton BB7<br>1PT | Yes                    | 103                 | 1                | 102                    | No comment   |  |  |  |
| <b>CQ</b><br>Barraclough                                  | Pendleton    | Barrow Primary<br>School, Old Row,<br>Barrow BB7 9AZ            | Yes                    | 75                  | 16               | 59                     | No comment   |  |  |  |
| CT1<br>Barrow   | Barrow       | Barrow Primary<br>School, Old Row,<br>Barrow BB7 9AZ            | Yes                    | 1468                | 169              | 1299                   | No comment   |  |  |  |
| CT3<br>Lamb Roe   | Whalley      | Barrow Primary<br>School, Old Row,<br>Barrow BB7 9AZ            | Yes                    | 338                 | 39               | 299                    | No comment   |  |  |  |



Scale: 1:18,188 Wiswell & Barrow Ward Date: 27 Apr 2018 © Grown copyright and database rights 2015 Ordnance Survey 100015611. You are permitted to use this data substy to enable you to respond to, or interact with, the organisation that provided you with the data. You are not permitted to copy, st. Pricence, distribute or set any of this data to third part cs in any form.